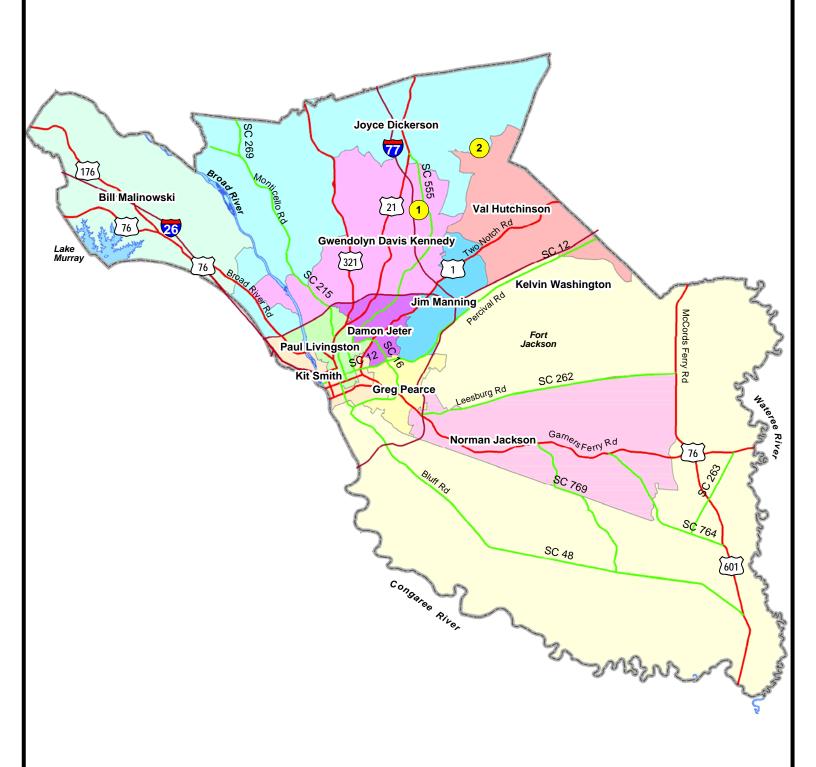
# RICHLAND COUNTY PLANNING COMMISSION



**APRIL 5, 2010** 

## RICHLAND COUNTY PLANNING COMMISSION APRIL 5, 2010



CASE NO.	APPLICANT	TMS NO.	LOCATION	DISTRICT
1. 10-03 MA	Killian Crossing, Matthew Congdon	17400-02-04, 12, 13 & 14	Killian Road	Kennedy
2. 10-06 MA	Lake Carolina, David Tuttle	23300-03-01 (p)	Ashland at Kelly Mill Road	Dickerson

#### RICHLAND COUNTY PLANNING COMMISSION

# Monday, April 5, 2010 Agenda 1:00 PM 2020 Hampton Street 2<sup>nd</sup> Floor, Council Chambers

STAFF Sparty Hammett, Asst. Co. Admin. ...... Interim Planning Director Anna Almeida, AICP ....... Deputy Planning Director Amelia R. Linder, Esq. ..... Attorney

PUBLIC MEETING CALL TO ORDER ...... Pat Palmer, Chairman

PUBLIC NOTICE ANNOUNCEMENT

#### PRESENTATION OF MINUTES FOR APPROVAL

a. March 2010 minutes

#### ROAD NAME APPROVALS

Page 1

#### **AGENDA AMENDMENTS**

#### MAP AMENDMENTS

Case #10-03 MA
 Matthew Congdon
 Killian Crossing
 PDD to Amended PDD(398.66 acres) & GC (17.29 acres)
 Killian Rd.
 17400-02-04/12/13 & 14
 Page 5

2. Case #10-06 MA

Lake Carolina

David Tuttle

PUD-2 to RU (22 acres)

TMS # 23300-03-01(p)

Ashland at Kelly Mill Rd

Page 13

3. Case # 10-07 MA

Map amendment for properties in the Crane Creek Master Plan Neighborhood District Page 19

#### TEXT AMENDMENTS

 AN ORDINANCE SO AS TO CORRECTLY REFLECT THAT SCHOOLS, INCLUDING PUBLIC AND PRIVATE, ARE PERMITTED IN THE M-1 ZONING DISTRICT.

Page 51

2. AN ORDINANCE SO AS TO ALLOW "BED AND BREAKFAST HOMES/INNS" AS A PERMITTED USE WITH SPECIAL REQUIREMENTS IN THE RU RURAL, OI OFFICE AND INSTITUTIONAL, NC NEIGHBORHOOD COMMERCIAL, AND GC GENERAL COMMERCIAL ZONING DISTRICTS; AND TO REMOVE "BED AND BREAKFAST HOMES/INNS" FROM THE M-1 ZONING DISTRICT.

Page 55

3. AN ORDINANCE AMENDING THE RICHLAND COUNTY CODE OF ORDINANCES; CHAPTER 26, LAND DEVELOPMENT; ARTICLE VII, GENERAL DEVELOPMENT, SITE, AND PERFORMANCE STANDARDS; SECTION 26-180, SIGNS; SUBSECTION (C), SIGNS EXEMPT FROM REGULATION; PARAGRAPH (1), GOVERNMENTAL SIGNS.

Page 63

**4.** AN ORDINANCE SO AS TO CORRECTLY IDENTIFY THE DEVELOPMENT REVIEW TEAM AS THE ENTITY THAT REVIEWS LAND DEVELOPMENT AND SUBDIVISIONS, AND HAS THE AUTHORITY TO REDUCE ROAD STANDARDS. Page 65

#### CONSIDERATION

CONSIDERATION OF AN ORDINANCE ESTABLISHING A ROAD IMPACT FEE PROGRAM IN RICHLAND COUNTY.
Page 67

#### **ADJOURNMENT**



#### DEPARTMENT OF PLANNING & DEVELOPMENT SERVICES

Post Office Box 192 • 2020 Hampton Street • Columbia, S.C. 29204 Planning (803) 576-2140 • Zoning & Land Development (803) 576-2180 Addressing (803) 576-2147 • Floodplain Management (803) 576-2150 Planning Fax: (803) 576-2181 • Zoning Fax: (803) 576-2182

March 15, 20210

To:

Suzie Hayes, Development Services

From:

Alfreda W Tindal, E9-1-1 Address Coordinator

CC:

Anna Almedia, Sparty Hammet

Date:

March 15, 2010

Re:

Public announcements for renaming Bethel Camp Rd located off Hard Scrabble Road

and adding directional to Hask Jacobs Roads located off Marthan Rd

According to South Carolina State Code Sec 6-29-1200, before a street name change can be given final approval by the Planning Commission, an announcement must be placed in the local newspaper 15 days prior to the Planning Commission monthly meeting. According to the inter-office Planning calendar, the next scheduled Planning Commission meeting is April 5, 2010; therefore I am sending this notice below to be included in your next advertisement package.

#### **Public Hearing Announcements**

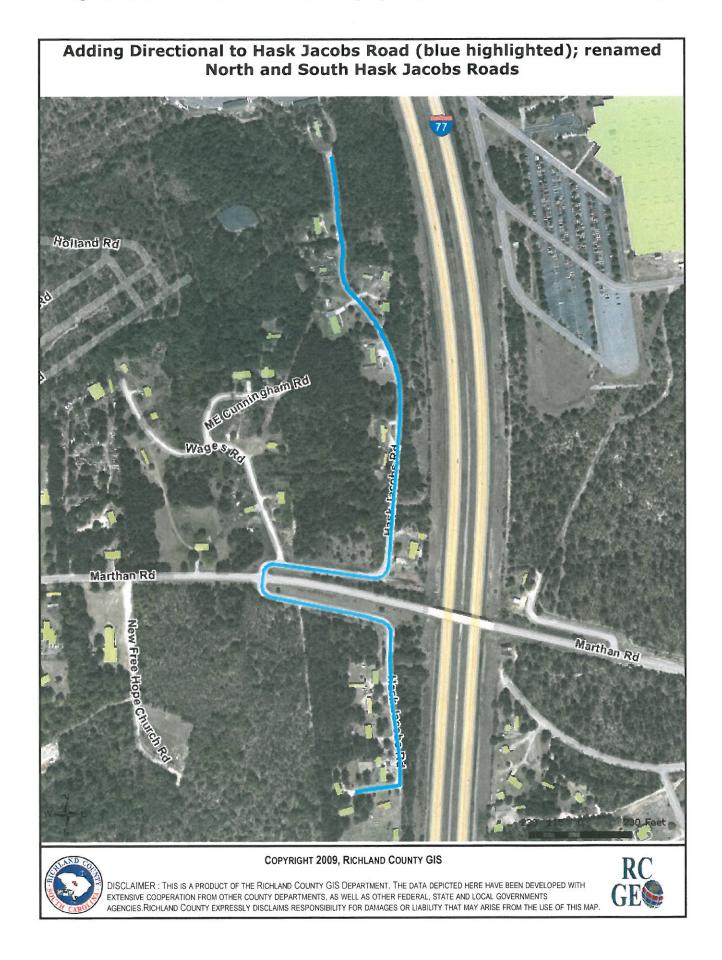
- 1. The Richland County Department of Public Works and Engineering has requested the renaming of Bethel Camp Church Rd (also known as Harold Street, per plat book R214, State Park Acres Subdivision) located off Hard Scrabble Road to Summer Crest Road.
- 2. The E9-1-1 Addressing Office of Richland County Planning & Development Services has received a request to add directional to Hask Jacobs Roads located off Marthan Road to South Hask Jacobs Road and North Hask Jacobs Road

If you have any questions or comments, please contact Alfreda Tindal, E-9-1-1 Addressing Coordinator @ (803) 576-2147 or tindala@rcgov.us.

If you have any questions or comments, please let me know. Thank you.

"Making the Safety of Richland County Citizens Our #1 Priority, One Address at a Time"







## Richland County Planning & Development Services Department

#### Map Amendment Staff Report

PC MEETING DATE: April 5, 2010 RC PROJECT: 10-03 MA

APPLICANT: Matthew Congdon

PROPERTY OWNER: Crossing Development, LLC

LOCATION: NE Quadrant of I-77 and Killian Road

TAX MAP NUMBER: 17400-02-04, 17400-02-12,

17400-02-14, and 17400-02-13

ACREAGE: 415.95 EXISTING ZONING: PDD

PROPOSED ZONING: PDD and GC

PROPOSED ACREAGE: 398.66 (PDD) 17.29 (GC)

PC SIGN POSTING: March 12, 2010

#### **Staff Recommendation**

#### **Approval**

#### **Background /Zoning History**

The current zoning, Planned Development District (PDD) reflects the zoning as approved under 06-28MA (Ordinance 085-06HR) on October 19, 2006. The site has frontage along Farrow Road, North Pines Road, Clemson Road and Killian Road.

#### Summary

The Planned Development (PDD) District is intended to allow flexibility in development that will result in improved design, character, and quality of new mixed-use developments, and that will preserve natural and scenic features of open spaces. Planned Development Districts must involve innovation in site planning for residential, commercial, institutional, and/or industrial developments within the district. Such developments must be in accordance with the comprehensive plan for the county, and in doing so, may provide for variations from the regulations of the county's zoning districts concerning use, setbacks, lot size, density, bulk, and other such requirements.

The General Commercial (GC) District is intended to accommodate a variety of commercial and nonresidential uses characterized primarily by retail, office, and service establishments and oriented primarily to major traffic arteries or extensive areas of predominantly commercial usage and characteristics.

No minimum lot size, except as required by DHEC. The maximum allowed density for residential uses is sixteen (16) dwelling units per acre.

Existing Zoning		
North:	RU	Residences
South:	HI, RU	Automotive Dealership, Vacant and undeveloped Heavy Industrial land.
East:	HI	Numerous Businesses and undeveloped land
West:	NA	I-77

#### **Plans & Policies**

The <u>2009 Richland County Comprehensive Plan "Future Land Use Map"</u> designates this area as a Priority Investment Area and Urban Village in the Northeast Planning Area.

#### **Priority Investment Area**

<u>Objective</u>: "Residential housing should be varied at moderate to high densities (4-16 dwelling units per acre). Residential developments are encouraged to contain a deliberate mix of residential, commercial, and civic uses and should include affordable housing."

<u>Compliance</u>: The proposed development will contain mixed uses with a range of housing opportunities.

#### **Urban Village**

<u>Objective</u>: "Housing types should be varied, at densities greater than eight dwelling units per acre. Residential areas are encouraged containing a mix of residential, commercial, and civic land uses. Multifamily may be used as a compatible high density development."

<u>Compliance</u>: The proposed development will contain mixed uses with a range of housing opportunities. These include 800 apartment units, 54 single family homes, 882 townhomes, 364 independent living units in addition to possible live work units.

The proposed Amendment is **in compliance** with the 2009 Richland County Comprehensive Plan.

#### Traffic Impact

The 2008 SCDOT traffic count Station # 285, is east of the site on Farrow Road. The Average Daily Traffic (ADT's) is 7,400. Farrow Road is classified as a two lane Undivided Collector, maintained by SCDOT with a design capacity of 8,600 ADT's. Farrow Road is currently functioning at the designed roadway capacity and operating at a Level of Service (LOS) "C".

#### Conclusion

The proposed zoning **would** compliment the surrounding land uses and would ultimately have a substantial impact on public services and traffic.

The proposed General Commercial parcel has frontage along (744.73) feet of frontage along Killian Road, and nine hundred and seventy seven (977.15) feet of frontage along Clemson Road making this site appropriate for general commercial uses.

The PDD proposes eight hundred (800) apartment units, fifty four (54) single family homes, eight hundred and eighty two (882) townhomes, and three hundred and sixty four (364) independent living units. The total number of residential units proposed is 2100 units. The commercial component of the proposed PDD will allow for four hundred (400) hotel rooms, five hundred thousand (500,000) square feet of office space, a fifty thousand (50,000) square feet theater, and one million three hundred thousand (1,300,000) square feet of retail. The total square footage of retail for the proposed development is one million eight hundred and fifty thousand (1,850,000) square feet.

The residential component of the project includes seventy two (72) acres of residential development that accounts for eighteen (18%) percent of the total acreage. The commercial component includes two hundred and twenty two point ten (220.10) acres and fifty five point two (55.2 %) percent of the total acreage. The green space component encompasses ninety six point seventy two (96.72) acres or twenty four point three (24.3 %) percent of the total acreage. The common space component of the project includes nine point ninety seven (9.97) acres or two point five (2.5 %) percent of the total acreage.

The proposed amendment will reduce the acreage of the PDD from 415.95 acres to 398.66 acres. The reduction in acreage would not reduce the number of dwelling units or the commercial square footage.

The identified Killian's Crossing green space acreage includes 96.27 acres of lakes, buffers, wetlands, and open space. The proposed development is centered around eighty five (85) acres of open space including a 17.11 acre lake. Approximately 25% of the development is reserved for open space.

The most southern parcel of the PDD is contiguous to fire station "Killian" number 27 on Farrow Road. The fire station contains six full time staff with 20 volunteers. There are three fire hydrants located along North Pines Road, four fire hydrants located along Farrow Road, and five located along Killian Road. Long Leaf Middle school is .6 miles east of the site while Killian Elementary school is .9 miles from the subject parcel. Water and sewer service will be provided by the City of Columbia.

The proposed rezoning request **is compatible** with the surrounding land uses. Planning Staff recommends **Approval** of this map amendment.

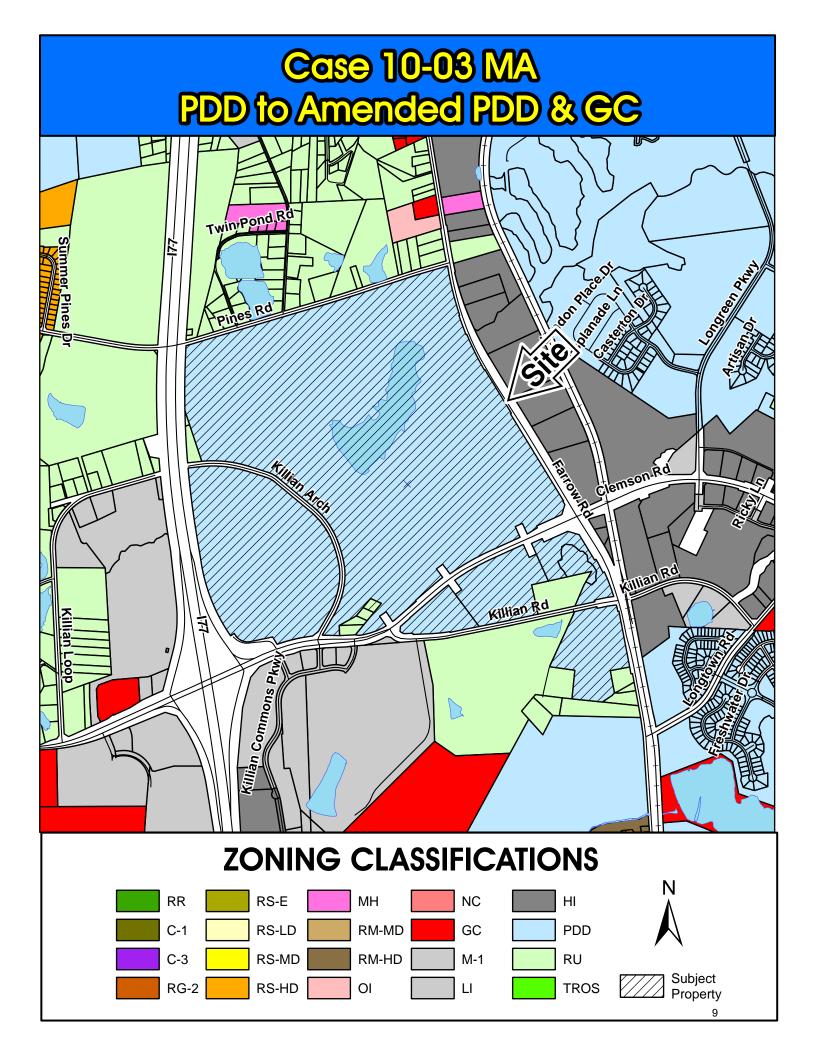
#### PROPOSED PDD CONDITIONS

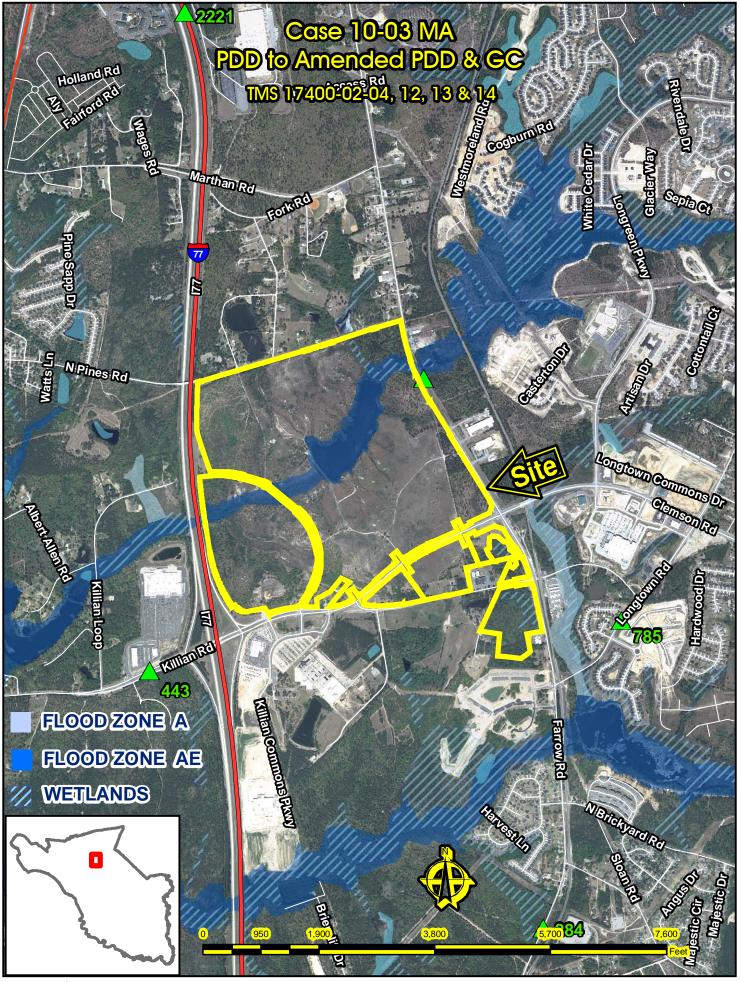
- a) The Applicant shall transmit a phasing plan to the Department prior to reviewing any construction plans.
- b) A traffic impact assessment shall be submitted at the time of major subdivision or major land development submission.
- c) All development shall conform to all current relevant land development regulations.
- d) Planned development regulations require development to adhere to landscape, parking and pedestrian regulations namely, <u>Sections 26-173, 26-176, and 26-179</u> for minimum standards. Richland County encourages this development to exceed these minimum standards.

- e) Proposed changes to the approved <u>Master Plan</u> described below are termed major changes and shall be subject to the requirements of Section 26-59 (j) (1) of the Richland County Land Development Code.
- f) The Applicant shall dedicate to Richland County right-of-way along Clemson, Killian and Farrow Road within the project boundaries in order to address traffic recommendations. This dedication would be required to be submitted prior to recording any bonded plats or land development approval for the project.
- g) All internal streets shall be privately owned.
- Access to the subject site shall conform to proposed design unless public safety issues are present at the site specific development review.
- i) The Applicant shall install a right turn (deceleration) lane and a left turn lane at the Farrow Road entrance.
- j) Transit facilities shall be provided for all neighborhoods within the PDD dedicated for public and school access.
- k) The developer should consider developing a plan for dedicating land for a School site for an <u>"on site elementary school"</u>, possibly a satellite facility of Midland Technical College.
- The developer should consider including a plan for a public safety, postal, and/or civic use.
- m) The Department shall receive the written US Army Corps of Engineers approval of the wetlands delineation and/or encroachment permit prior to approval of the preliminary subdivision plans.
- n) The Department shall receive the written FEMA approval of the 100 year flood elevation statement prior to approval of the preliminary subdivision plans.
- o) The applicant shall consider utilizing "Low Impact Design (LID)" or other acceptable stormwater management technologies.
- p) Richland County shall not be responsible for the enforcement of any deed restrictions imposed by the applicant, the developer, or their successors in interest.
- q) All the conditions described herein shall apply to the applicant, the developer and/or their successors in interest.

#### **Zoning Public Hearing Date**

**April 27, 2010** 





## CASE 10-03 MA From PDD to PDD/GC

TMS# 17400-02-04, 17400-02-12, 17400-02-14, 17400-02-13(GC) I-77, Killian Rd, & Farrow Rd







## Richland County Planning & Development Services Department

#### Map Amendment Staff Report

PC MEETING DATE: April 5, 2010 RC PROJECT: 10-06 MA APPLICANT: David Tuttle

PROPERTY OWNER: Lake Carolina Development, LLC

LOCATION: Kelly Mill Road

TAX MAP NUMBER: 23300-03-01 (P) ACREAGE: 22.05 acres

EXISTING ZONING: PDD PROPOSED ZONING: RU

PC SIGN POSTING: March 13, 2010

#### **Staff Recommendation**

#### **Approval**

#### **Background /Zoning History**

The current zoning, Planned Development District (PDD) reflects the zoning as approved under 07-21MA (Ordinance 038-07HR) on May 1<sup>st</sup>, 2007.

The parcel contains one thousand two hundred and twenty four (1224.64) feet of frontage along Kelly Mill Road.

#### Summary

The Rural (RU) District is intended to provide areas for low intensity agricultural uses and very-low density single-family, detached residential home construction. RU zoning is intended to provide for the preservation of open space, farmland and rural areas, and to protect and encourage the integrity of existing rural communities.

Minimum lot area: 33,000 square feet or as determined by DHEC, but in no case shall it be less than 33,000 square feet. Maximum density standard: no more than one (1) principle dwelling unit may be places on a lot except permitted accessory dwelling units.

<b>Existing Zoning</b>		
North:	RU, RS-LD	Undeveloped, Residential (Crickentree)
South:	PDD	Undeveloped and Residential lots
East:	PDD	Undeveloped and Residential lots
West:	PDD	Residential

#### **Plans & Policies**

The <u>2009 Richland County Comprehensive Plan "Future Land Use Map"</u> designates this area as **Suburban** in the **Northeast Planning Area**.

#### Suburban Area

<u>Objective</u>: "Institutional uses such as schools, libraries, government facilities, police and fire stations should be located in appropriate locations along major roads and traffic junctions serving the community. Locations should be considered on a case by case basis. Public facilities such as schools, libraries, and recreation centers should be located where they reinforce neighborhoods and communities."

<u>Compliance</u>: The school would be located in the Lake Carolina PDD and would help service the educational needs of the surrounding community.

The proposed Amendment is **in compliance** with the 2009 Richland County Comprehensive Plan.

#### Traffic Impact

The 2008 SCDOT traffic count (Station # 705), east of Hardscrabble Road on Rimer Pond Road shows 3,800 Average Daily Trips (ADT's). Rimer Pond Road and Kelly Mill Road are classified as a two lane Undivided Collector, maintained by SCDOT with a design capacity of 8,600 ADT's. Rimer Pond Road is currently operating at a Level of Service (LOS) "A".

Neither Rimer Pond Road nor Kelly Mill Road are planned or programmed for improvements. The proposed elementary school will be required to complete a Traffic Impact Analysis (TIA) as part of the land development permit process.

#### Conclusion

The proposed amendment would reduce the overall acreage of the Lake Carolina PDD from 1,268.1 acres to 1246.1 acres a reduction of (22.05) acres. The elimination of 22.05 acres from the existing PDD will reduce the total allowable dwelling units from 7,158 dwelling units to 7,076 dwelling units.

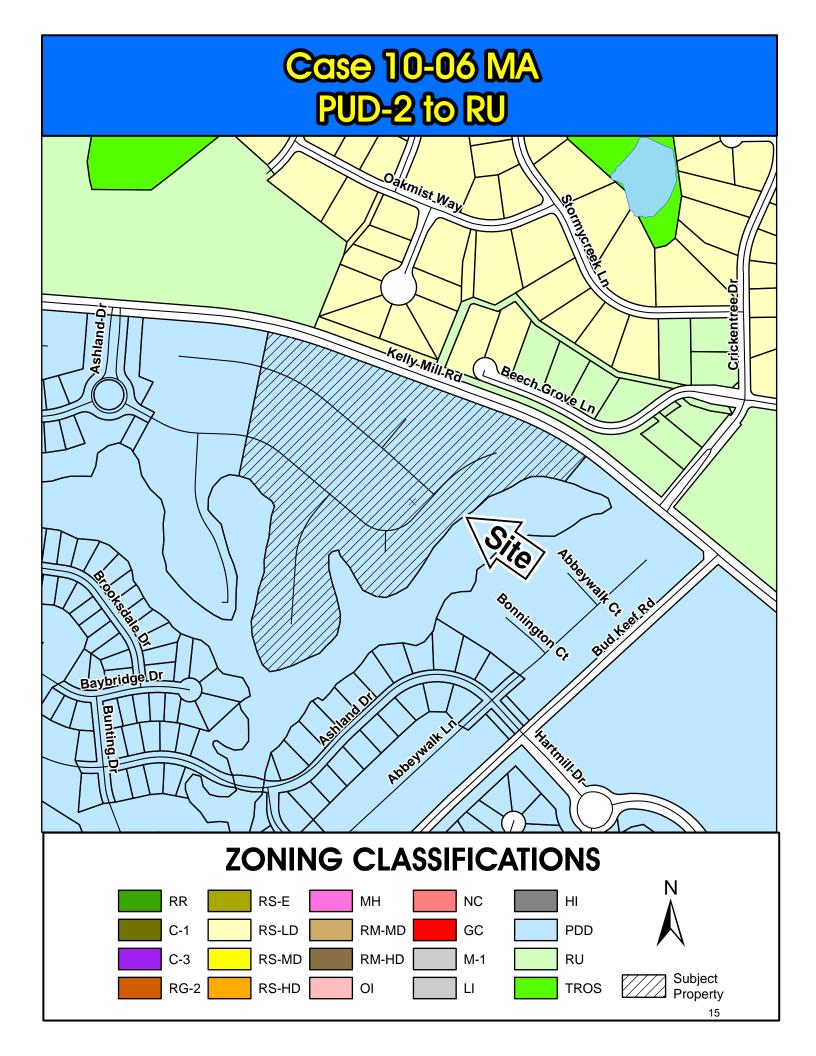
The Bear Creek fire station (station number 25) located on Heins Road is roughly 2.2 miles from the subject parcel. The closest fire hydrant is located near the entrance of the Crickentree subdivision along Crickentree Drive. The next closes fire hydrant is located at the Intersection of Kelley Mill Road and Bud Keef Road.

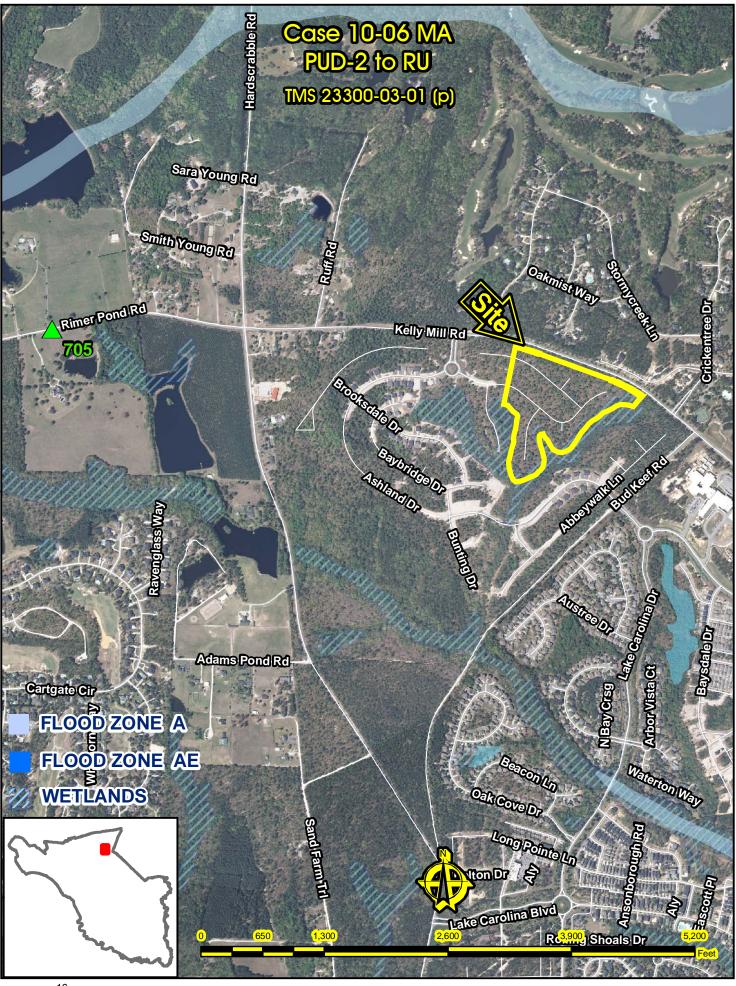
The proposed amendment is for the placement of a school to service the surrounding residential area. The site is suitable for a school location due to its close proximity to existing residential subdivisions and the need for new facilities. This proposed location would eliminate the need for busing students to surrounding area schools.

The proposed Zoning Map Amendment **is compatible** with the surrounding land uses. Planning Staff recommends **Approval** of this map amendment.

#### **Zoning Public Hearing Date**

**April 27, 2010** 





## CASE 10-06 MA From PDD to RU

TMS# 23300-03-01(P)

Kelly Mill Road





#### STATE OF SOUTH CAROLINA COUNTY COUNCIL OF RICHLAND COUNTY ORDINANCE NO. \_\_\_\_-10HR

AN ORDINANCE AMENDING THE ZONING MAP OF UNINCORPORATED RICHLAND COUNTY, SOUTH CAROLINA, BY APPLYING THE CC (CRANE CREEK NEIGHBORHOOD DISTRICT) ZONING TO CERTAIN REAL PROPERTY LOCATED WITHIN AN UNINCORPORATED AREA OF RICHLAND COUNTY; AND PROVIDING FOR SEVERABILITY AND AN EFFECTIVE DATE.

Pursuant to the authority granted by the Constitution of the State of South Carolina and the General Assembly of the State of South Carolina, BE IT ENACTED BY RICHLAND COUNTY COUNCIL:

<u>Section I.</u> The Zoning Map of unincorporated Richland County is hereby amended to change the real property described in Exhibit A, which is attached hereto, from RU (Rural District) zoning to CC-1 (Crane Creek-1 Neighborhood District) zoning.

<u>Section II</u>. The Zoning Map of unincorporated Richland County is hereby amended to change the real property described in Exhibit B, which is attached hereto, from RS-LD (Residential, Single-Family – Low Density District) zoning to CC-1 (Crane Creek-1 Neighborhood District) zoning.

<u>Section III</u>. The Zoning Map of unincorporated Richland County is hereby amended to change the real property described in Exhibit C, which is attached hereto, from RS-MD (Residential, Single-Family – Medium Density District) zoning to CC-1 (Crane Creek-1 Neighborhood District) zoning.

<u>Section IV</u>. The Zoning Map of unincorporated Richland County is hereby amended to change the real property described in Exhibit D, which is attached hereto, from RS-HD (Residential, Single-Family – High Density District) zoning to CC-1 (Crane Creek-1 Neighborhood District) zoning.

<u>Section V</u>. The Zoning Map of unincorporated Richland County is hereby amended to change the real property described in Exhibit E, which is attached hereto, from RM-HD (Residential, Multi-Family – High Density District) zoning to CC-1 (Crane Creek-1 Neighborhood District) zoning.

<u>Section VI.</u> The Zoning Map of unincorporated Richland County is hereby amended to change the real property described in Exhibit F, which is attached hereto, from MH (Manufactured Home Residential District) zoning to CC-1 (Crane Creek-1 Neighborhood District) zoning.

<u>Section VII</u>. The Zoning Map of unincorporated Richland County is hereby amended to change the real property described in Exhibit G, which is attached hereto, from OI (Office and Institutional District) zoning to CC-1 (Crane Creek-1 Neighborhood District) zoning.

<u>Section VIII</u>. The Zoning Map of unincorporated Richland County is hereby amended to change the real property described in Exhibit H, which is attached hereto, from NC (Neighborhood Commercial District) zoning to CC-1 (Crane Creek-1 Neighborhood District) zoning.

<u>Section IX</u>. The Zoning Map of unincorporated Richland County is hereby amended to change the real property described in Exhibit I, which is attached hereto, from GC (General Commercial District) zoning to CC-1 (Crane Creek-1 Neighborhood District) zoning.

<u>Section X</u>. The Zoning Map of unincorporated Richland County is hereby amended to change the real property described in Exhibit J, which is attached hereto, from M-1 (Light Industrial District) zoning to CC-1 (Crane Creek-1 Neighborhood District) zoning.

<u>Section XI</u>. The Zoning Map of unincorporated Richland County is hereby amended to change the real property described in Exhibit K, which is attached hereto, from LI (Light Industrial District) zoning to CC-1 (Crane Creek-1 Neighborhood District) zoning.

<u>Section XII</u>. The Zoning Map of unincorporated Richland County is hereby amended to change the real property described in Exhibit L, which is attached hereto, from PDD (Planned Development District) zoning to CC-1 (Crane Creek-1 Neighborhood District) zoning.

<u>Section XIII</u>. The Zoning Map of unincorporated Richland County is hereby amended to change the real property described in Exhibit M, which is attached hereto, from RU (Rural District) zoning to CC-2 (Crane Creek-2 Neighborhood District) zoning.

<u>Section XIV</u>. The Zoning Map of unincorporated Richland County is hereby amended to change the real property described in Exhibit N, which is attached hereto, from RS-LD (Residential, Single-Family – Low Density District) zoning to CC-2 (Crane Creek-2 Neighborhood District) zoning.

<u>Section XV</u>. The Zoning Map of unincorporated Richland County is hereby amended to change the real property described in Exhibit O, which is attached hereto, from NC (Neighborhood Commercial District) zoning to CC-2 (Crane Creek-2 Neighborhood District) zoning.

<u>Section XVI</u>. The Zoning Map of unincorporated Richland County is hereby amended to change the real property described in Exhibit P, which is attached hereto, from RU (Rural District) zoning to CC-3 (Crane Creek-3 Neighborhood District) zoning.

<u>Section XVII</u>. The Zoning Map of unincorporated Richland County is hereby amended to change the real property described in Exhibit Q, which is attached hereto, from RS-HD (Residential, Single-Family – High Density District) zoning to CC-3 (Crane Creek-3 Neighborhood District) zoning.

<u>Section XVIII</u>. The Zoning Map of unincorporated Richland County is hereby amended to change the real property described in Exhibit R, which is attached hereto, from GC (General Commercial District) zoning to CC-3 (Crane Creek-3 Neighborhood District) zoning.

<u>Section XIX</u>. The Zoning Map of unincorporated Richland County is hereby amended to change the real property described in Exhibit S, which is attached hereto, from M-1 (Light Industrial District) zoning to CC-3 (Crane Creek-3 Neighborhood District) zoning.

<u>Section XX</u>. The Zoning Map of unincorporated Richland County is hereby amended to change the real property described in Exhibit T, which is attached hereto, from PDD (Planned Development District) zoning to CC-3 (Crane Creek-3 Neighborhood District) zoning.

<u>Section XXI</u>. The Zoning Map of unincorporated Richland County is hereby amended to change the real property described in Exhibit U, which is attached hereto, from M-1 (Light Industrial District) zoning to CC-4 (Crane Creek-4 Neighborhood District) zoning.

<u>Section XXII</u>. The Zoning Map of unincorporated Richland County is hereby amended to change the real property described in Exhibit V, which is attached hereto, from LI (Light Industrial District) zoning to CC-4 (Crane Creek-4 Neighborhood District) zoning.

<u>Section XXIII</u>. The Zoning Map of unincorporated Richland County is hereby amended to change the real property described in Exhibit W, which is attached hereto, from HI (Heavy Industrial District) zoning to CC-4 (Crane Creek-4 Neighborhood District) zoning.

Section XXIV. A map of the Crane Creek Neighborhood District is attached hereto as Exhibit X.

<u>Section XXV</u>. Upon enactment of this ordinance, any development of a property that is listed on one of the exhibits, which are attached hereto, shall conform to the relevant requirements of Section 26-111 (CC Crane Creek Neighborhood District) of the Richland County Code of Ordinances.

<u>Section XXVI</u>. If any section, subsection, or clause of this Ordinance shall be deemed to be unconstitutional, or otherwise invalid, the validity of the remaining sections, subsections, and clauses shall not be affected thereby.

<u>Section XXVII</u>. All ordinances or parts of ordinances in conflict with the provisions of this ordinance are hereby repealed.

### 

Third Reading:

Exhibit A TMS Numbers of property rezoned from RU to CC-1 zoning:

	1 =	T _	Γ =	T
R07700-03-10	R09404-01-08	R09501-03-20	R09613-05-02	R09613-07-05
R09403-02-01	R09404-01-09	R09501-03-21	R09613-05-03	R09613-07-06
R09403-02-02	R09404-01-10	R09501-03-22	R09613-05-04	R09613-07-07
R09403-02-03	R09404-01-11	R09501-03-23	R09613-05-05	R09613-07-08
R09403-02-04	R09404-01-12	R09501-03-24	R09613-05-06	R09613-07-09
R09403-02-05	R09404-01-13	R09502-01-17	R09613-05-07	R09613-07-10
R09403-02-06	R09404-01-14	R09502-01-20	R09613-05-08	R09613-07-11
R09403-02-07	R09404-01-15	R09502-01-22	R09613-05-09	R09613-07-12
R09403-02-08	R09404-01-16	R09502-01-23	R09613-05-10	R09613-07-13
R09403-02-09	R09404-01-17	R09502-01-24	R09613-05-11	R09613-07-14
R09403-02-10	R09404-01-18	R09502-01-25	R09613-05-12	R09613-07-15
R09403-02-12	R09404-01-19	R09502-01-27	R09613-05-13	R09613-07-16
R09403-02-13	R09404-01-20	R09502-01-28	R09613-05-14	R09613-08-03
R09403-02-14	R09404-01-21	R09503-01-07	R09613-05-15	R09613-08-05
R09403-02-15	R09404-02-02	R09503-01-08	R09613-05-16	R09613-08-06
R09403-02-16	R09407-01-01	R09505-01-01	R09613-05-17	R09613-08-07
R09403-02-18	R09407-01-02	R09505-01-04	R09613-05-18	R09613-08-08
R09403-02-19	R09407-01-03	R09505-01-05	R09613-05-19	R09613-08-09
R09403-02-20	R09408-01-01	R09505-01-06	R09613-05-20	R09613-08-12
R09403-02-21	R09408-01-02	R09505-01-07	R09613-05-21	R09613-08-13
R09403-02-22	R09408-01-04	R09505-01-08	R09613-05-23	R09613-08-14
R09403-02-23	R09408-01-05	R09505-01-09	R09613-05-24	R09613-08-15
R09403-02-24	R09408-01-06	R09505-01-10	R09613-06-01	R09613-09-01
R09403-02-25	R09408-01-07	R09505-01-11	R09613-06-02	R09613-09-02
R09403-02-26	R09408-01-08	R09505-01-12	R09613-06-03	R09613-09-03
R09403-03-01	R09408-01-09	R09505-01-13	R09613-06-04	R09613-09-04
R09403-03-02	R09408-01-10	R09508-04-01	R09613-06-05	R09613-09-05
R09403-03-03	R09408-01-11	R09513-01-08	R09613-06-06	R09613-09-06
R09403-03-04	R09411-05-71	R09516-09-02	R09613-06-07	R09613-09-07
R09403-03-05	R09414-01-01	R09600-01-37	R09613-06-08	R09613-09-08
R09403-03-06	R09501-01-02	R09600-01-38	R09613-06-09	R09613-09-09
R09403-03-07	R09501-01-03	R09600-01-45	R09613-06-10	R09613-09-14
R09403-03-08	R09501-01-04	R09600-01-46	R09613-06-11	R09613-10-02
R09403-03-09	R09501-01-05	R09600-01-47	R09613-06-12	R09613-10-03
R09403-03-10	R09501-01-07	R09600-01-48	R09613-06-13	R09613-10-04
R09403-04-01	R09501-01-08	R09600-01-49	R09613-06-14	R09613-10-05
R09403-04-02	R09501-03-01	R09600-01-50	R09613-06-15	R09613-10-06
R09403-04-03	R09501-03-08	R09600-01-51	R09613-06-16	R09613-10-07
R09403-04-04	R09501-03-10	R09600-01-52	R09613-06-17	R09613-10-08
R09403-04-05	R09501-03-11	R09600-01-53	R09613-06-18	R09613-10-09
R09403-04-06	R09501-03-12	R09600-01-54	R09613-06-19	R09613-10-10
R09403-04-07	R09501-03-13	R09600-01-55	R09613-06-20	R11803-01-14
R09403-04-08	R09501-03-14	R09600-01-56	R09613-06-21	R11904-01-14
R09404-01-03	R09501-03-15	R09600-01-57	R09613-06-22	R11904-01-16
R09404-01-04	R09501-03-16	R09600-01-58	R09613-07-01	R11904-01-18
R09404-01-05	R09501-03-17	R09600-01-67	R09613-07-02	R12002-01-28
R09404-01-06	R09501-03-18	R09600-02-15	R09613-07-03	
R09404-01-07	R09501-03-19	R09613-05-01	R09613-07-04	

Exhibit B

TMS Numbers of property rezoned from RS-LD to CC-1 zoning:

R09502-01-41	R09504-04-03	R09504-05-21	R09600-01-39	R09605-01-16
R09503-01-01	R09504-04-04	R09504-06-01	R09600-01-62	R09605-01-17
R09503-01-02	R09504-05-01	R09504-06-02	R09605-01-01	R09605-01-18
R09503-01-03	R09504-05-02	R09504-06-03	R09605-01-02	R09605-02-01
R09503-01-04	R09504-05-03	R09504-06-04	R09605-01-03	R09605-02-02
R09503-01-05	R09504-05-04	R09508-02-01	R09605-01-04	R09605-02-03
R09503-01-06	R09504-05-05	R09508-02-02	R09605-01-05	R09605-02-04
R09503-02-01	R09504-05-06	R09508-02-03	R09605-01-06	R09605-02-05
R09504-01-12	R09504-05-07	R09508-02-04	R09605-01-07	R09605-02-06
R09504-01-13	R09504-05-12	R09508-03-01	R09605-01-08	R09605-02-07
R09504-01-14	R09504-05-13	R09508-03-02	R09605-01-09	R09605-02-08
R09504-01-15	R09504-05-14	R09508-03-03	R09605-01-11	R09605-02-09
R09504-01-16	R09504-05-15	R09508-03-04	R09605-01-12	R09605-02-10
R09504-01-17	R09504-05-16	R09508-03-05	R09605-01-13	R09605-02-11
R09504-01-18	R09504-05-19	R09508-03-06	R09605-01-14	R09605-02-12
R09504-01-19	R09504-05-20	R09508-03-07	R09605-01-15	

Exhibit C TMS Numbers of property rezoned from RS-MD to CC-1 zoning:

_	T -		T -	1 -
R09504-01-02	R09505-05-06	R09510-05-10	R11902-01-04	R11902-07-11
R09504-01-03	R09505-05-07	R09510-05-11	R11902-01-05	R11902-07-12
R09504-01-04	R09506-06-01	R09510-05-12	R11902-01-06	R11902-07-13
R09504-01-05	R09506-06-02	R09514-01-02	R11902-01-07	R11902-07-14
R09504-01-06	R09506-06-04	R09514-01-03	R11902-01-08	R11902-07-15
R09504-01-07	R09506-06-05	R09514-01-05	R11902-01-09	R11902-07-16
R09504-01-08	R09506-06-06	R09514-01-06	R11902-01-10	R11902-07-17
R09504-01-09	R09506-06-07	R09514-01-07	R11902-01-11	R11902-07-18
R09504-01-10	R09506-06-08	R09514-01-08	R11902-01-12	R11902-07-19
R09504-01-11	R09506-06-09	R09514-01-09	R11902-01-13	R11902-07-20
R09504-02-01	R09506-06-10	R09514-01-10	R11902-01-14	R11902-07-21
R09504-02-02	R09506-06-11	R09514-01-11	R11902-01-15	R11902-07-22
R09504-02-03	R09506-06-12	R09514-01-12	R11902-01-16	R11902-07-23
R09504-02-04	R09506-06-13	R09514-02-01	R11902-01-17	R11902-08-01
R09504-02-05	R09506-08-52	R09514-02-02	R11902-01-18	R11902-08-02
R09504-02-06	R09506-08-53	R09514-02-03	R11902-01-19	R11902-08-03
R09504-02-07	R09506-08-54	R09514-02-04	R11902-01-20	R11902-08-04
R09504-02-08	R09506-08-55	R09514-02-05	R11902-01-21	R11902-08-05
R09504-02-09	R09506-08-57	R09514-03-01	R11902-01-22	R11902-08-06
R09504-02-10	R09506-08-58	R09514-03-02	R11902-01-23	R11902-08-07
R09504-02-11	R09506-08-59	R09514-03-03	R11902-01-24	R11902-08-08
R09504-02-12	R09506-08-60	R09514-03-04	R11902-01-25	R11902-08-09
R09504-03-01	R09506-08-61	R09514-03-05	R11902-01-26	R11902-08-10
R09504-03-02	R09506-08-63	R09514-04-01	R11902-01-27	R11902-08-11
R09504-03-03	R09506-08-64	R09514-04-02	R11902-01-28	R11902-08-12
R09504-03-04	R09506-08-65	R09514-04-03	R11902-01-29	R11902-08-13
R09504-03-05	R09506-08-66	R09514-04-04	R11902-01-30	R11902-08-14
R09504-03-06	R09506-08-67	R09514-04-05	R11902-02-01	R11902-08-15
R09504-03-07	R09506-08-68	R09514-04-06	R11902-02-02	R11902-08-16
R09504-03-08	R09506-08-69	R09514-04-07	R11902-02-03	R11902-08-17
R09504-03-09	R09508-01-01	R09514-04-09	R11902-02-04	R11902-08-18
R09504-03-10	R09509-01-01	R09514-04-10	R11902-02-05	R11902-08-19
R09504-03-11	R09509-01-02	R09514-04-11	R11902-02-06	R11902-08-20
R09504-03-12	R09509-02-01	R09514-04-12	R11902-02-07	R11902-08-21
R09504-03-13	R09509-02-03	R09514-04-13	R11902-02-08	R11902-08-22
R09504-03-14	R09509-02-04	R09514-04-14	R11902-02-09	R11902-08-23
R09504-03-15	R09509-02-05	R09514-04-15	R11902-02-10	R11902-08-24
R09504-03-16	R09509-02-06	R09514-04-16	R11902-02-11	R11902-08-25
R09504-03-18	R09509-02-07	R09514-04-17	R11902-02-12	R11902-08-26
R09504-03-19	R09509-02-08	R09514-04-18	R11902-02-13	R11902-08-27
R09504-03-20	R09509-02-09	R09514-04-19	R11902-02-14	R11902-09-01
R09504-03-22	R09509-02-10	R09514-04-20	R11902-02-15	R11902-09-02
R09504-03-23	R09509-02-11	R09514-05-01	R11902-05-01	R11902-09-03
R09504-03-24	R09509-02-12	R09514-05-02	R11902-05-02	R11902-09-04
R09504-03-25	R09509-02-14	R09514-05-03	R11902-05-03	R11902-09-05
R09504-03-26	R09509-02-15	R09514-05-04	R11902-05-04	R11902-09-06
R09504-03-27	R09509-02-16	R09514-05-05	R11902-05-05	R11902-09-07
R09504-03-29	R09509-02-17	R09514-05-06	R11902-05-06	R11902-09-08
R09504-03-30	R09509-02-18	R09514-06-01	R11902-05-07	R11902-09-09
R09504-03-31	R09509-02-19	R09514-06-02	R11902-05-08	R11902-09-10

R09504-03-32	R09509-02-20	R09514-06-03	R11902-05-09	R11902-09-11
R09504-03-33	R09509-02-21	R09514-06-04	R11902-05-11	R11903-01-13
R09505-02-01	R09509-02-22	R09514-06-05	R11902-05-12	R11903-01-14
R09505-02-02	R09509-12-03	R09514-06-06	R11902-05-13	R11903-01-15
R09505-02-03	R09509-12-04	R09514-06-07	R11902-05-14	R11903-01-16
R09505-02-04	R09509-12-05	R09515-03-18	R11902-05-15	R11903-01-17
R09505-02-05	R09509-12-06	R09515-03-19	R11902-05-16	R11903-01-18
R09505-02-06	R09509-13-01	R09515-03-20	R11902-06-01	R11903-01-19
R09505-02-07	R09509-13-02	R09515-03-21	R11902-06-02	R11903-01-20
R09505-02-08	R09509-13-03	R09515-03-22	R11902-06-03	R11903-02-01
R09505-02-09	R09509-13-04	R09515-03-23	R11902-06-04	R11903-02-02
R09505-02-10	R09509-13-05	R09515-04-01	R11902-06-05	R11903-02-03
R09505-02-11	R09509-13-06	R09515-04-02	R11902-06-06	R11903-02-04
R09505-02-12	R09509-13-07	R09515-04-03	R11902-06-07	R11903-03-18
R09505-02-13	R09509-13-08	R09515-04-04	R11902-06-08	R11903-03-19
R09505-02-14	R09509-13-09	R09515-04-05	R11902-06-09	R11903-03-20
R09505-02-15	R09509-13-10	R09515-04-06	R11902-06-10	R11903-03-21
R09505-02-16	R09509-13-11	R09515-04-07	R11902-06-11	R11903-03-22
R09505-03-01	R09509-13-12	R09515-04-08	R11902-06-12	R11903-03-23
R09505-03-02	R09509-13-13	R09515-04-09	R11902-06-13	R11903-03-24
R09505-03-03	R09509-13-14	R09515-04-10	R11902-07-02	R11903-03-25
R09505-03-04	R09509-13-15	R09515-04-11	R11902-07-03	R11903-03-26
R09505-03-15	R09509-13-16	R09515-05-02	R11902-07-04	R11903-03-27
R09505-03-16	R09510-05-01	R09515-05-03	R11902-07-06	R11903-03-28
R09505-03-17	R09510-05-02	R11902-01-01	R11902-07-07	R11903-03-29
R09505-04-02	R09510-05-05	R11902-01-02	R11902-07-08	
R09505-05-01	R09510-05-09	R11902-01-03	R11902-07-09	
R09505-05-03				
R09505-05-05				
				•

Exhibit D

TMS Numbers of property rezoned from RS-HD to CC-1 zoning:

R09410-01-01	R09412-08-20	R09506-04-27	R09509-10-03	R09515-03-38
R09411-01-02	R09412-08-21	R09506-04-28	R09509-10-04	R09515-03-39
R09411-01-03	R09412-08-22	R09506-05-01	R09509-10-05	R09515-03-40
R09411-01-04	R09412-08-23	R09506-05-02	R09509-10-06	R09515-03-41
R09411-01-05	R09412-08-24	R09506-05-03	R09509-10-07	R09515-03-42
R09411-01-06	R09412-08-25	R09506-05-04	R09509-10-08	R09515-03-43
R09411-01-07	R09412-08-26	R09506-05-05	R09509-10-09	R09515-03-44
R09411-01-08	R09412-08-28	R09506-05-06	R09509-10-10	R09515-03-45
R09411-01-09	R09412-08-29	R09506-05-07	R09509-10-13	R09515-03-46
R09411-01-10	R09412-08-30	R09506-05-08	R09509-10-14	R09516-01-01
R09411-01-11	R09412-08-31	R09506-05-09	R09509-10-15	R09516-01-02
R09411-01-12	R09412-08-32	R09506-05-10	R09509-10-16	R09516-01-27
R09411-01-13	R09412-08-33	R09506-05-11	R09509-10-17	R09516-02-01
R09411-01-14	R09412-09-01	R09506-05-12	R09509-10-18	R09516-02-02
R09411-01-16	R09412-09-02	R09506-05-13	R09509-10-19	R09516-02-03
R09411-01-17	R09412-09-03	R09506-05-14	R09509-10-20	R09516-02-04
R09411-01-18	R09412-09-04	R09506-05-15	R09509-10-21	R09516-02-05
R09411-01-21	R09412-09-05	R09506-05-16	R09509-10-22	R09516-02-06
R09411-01-22	R09412-09-06	R09506-05-17	R09509-10-23	R09516-02-07
R09411-01-23	R09412-09-07	R09506-05-18	R09509-10-24	R09516-02-08
R09411-01-24	R09412-09-08	R09506-05-19	R09509-11-01	R09516-02-09
R09411-01-28	R09412-09-09	R09506-07-01	R09509-11-02	R09516-02-10
R09411-02-01	R09412-09-10	R09506-07-02	R09509-11-03	R09516-02-11
R09411-02-02	R09412-09-11	R09506-07-03	R09509-11-04	R09516-02-12
R09411-02-03	R09412-09-12	R09506-07-04	R09509-11-05	R09516-02-13
R09411-02-04	R09412-09-13	R09506-07-05	R09510-01-01	R09516-02-14
R09411-02-05	R09412-09-14	R09506-07-06	R09510-01-02	R09516-02-15
R09411-02-06	R09412-09-15	R09506-07-07	R09510-01-03	R09516-03-01
R09411-02-07	R09412-09-16	R09506-08-01	R09510-01-04	R09516-03-02
R09411-02-08	R09412-09-17	R09506-08-02	R09510-01-05	R09516-03-03
R09411-02-09	R09412-09-18	R09506-08-03	R09510-01-07	R09516-03-04
R09411-02-12	R09412-09-19	R09506-08-04	R09510-01-08	R09516-03-05
R09411-02-13	R09412-09-20	R09506-08-05	R09510-01-09	R09516-03-06
R09411-03-01	R09412-09-21	R09506-08-06	R09510-01-10	R09516-03-07
R09411-03-02	R09412-09-22	R09506-08-07	R09510-01-11	R09516-03-08
R09411-03-03	R09412-09-23	R09506-08-08	R09510-01-13	R09516-03-09
R09411-03-04	R09412-09-24	R09506-08-09	R09510-02-01	R09516-03-10
R09411-03-05	R09412-09-25	R09506-08-10	R09510-02-02	R09516-03-11
R09411-03-06	R09412-09-26	R09506-08-11	R09510-02-03	R09516-03-12
R09411-03-07	R09412-09-27	R09506-08-12	R09510-02-04	R09516-03-13
R09411-03-08	R09412-09-28	R09506-08-13	R09510-02-05	R09516-04-01
R09411-03-09	R09412-09-29	R09506-08-14	R09510-02-06	R09516-04-02
R09411-03-10	R09412-09-30	R09506-08-15	R09510-02-07	R09516-04-03
R09411-03-11	R09412-09-31	R09506-08-16	R09510-02-08	R09516-04-04
R09411-03-12	R09412-09-32	R09506-08-17	R09510-02-09	R09516-04-05
R09411-03-13	R09412-09-33	R09506-08-18	R09510-02-10	R09516-05-01
R09411-03-14	R09415-01-01	R09506-08-19	R09510-02-11	R09516-05-02
R09411-03-15	R09415-01-02	R09506-08-20	R09510-02-12	R09516-05-03
R09411-03-16	R09415-01-03	R09506-08-21	R09510-02-13	R09516-06-19
R09411-03-17	R09415-01-04	R09506-08-22	R09510-02-14	R09516-06-20
R09411-03-08 R09411-03-09 R09411-03-10 R09411-03-11 R09411-03-12 R09411-03-14 R09411-03-15 R09411-03-16	R09412-09-27 R09412-09-28 R09412-09-29 R09412-09-30 R09412-09-31 R09412-09-32 R09412-09-33 R09415-01-01 R09415-01-02 R09415-01-03	R09506-08-12 R09506-08-13 R09506-08-14 R09506-08-15 R09506-08-16 R09506-08-17 R09506-08-18 R09506-08-19 R09506-08-20 R09506-08-21	R09510-02-04 R09510-02-05 R09510-02-06 R09510-02-07 R09510-02-08 R09510-02-10 R09510-02-11 R09510-02-12 R09510-02-13	R09516-03-13 R09516-04-01 R09516-04-02 R09516-04-03 R09516-04-04 R09516-05-01 R09516-05-02 R09516-05-03 R09516-06-19

				<u> </u>
R09411-03-18	R09415-01-05	R09506-08-23	R09510-02-15	R09516-06-22
R09411-03-19	R09415-01-06	R09506-08-24	R09510-02-16	R09516-06-24
R09411-03-20	R09415-01-07	R09506-08-25	R09510-02-17	R09516-06-26
R09411-03-21	R09415-01-08	R09506-08-26	R09510-02-18	R09516-06-27
R09411-03-22	R09415-01-09	R09506-08-27	R09510-02-19	R09516-06-28
R09411-03-23	R09415-01-10	R09506-08-28	R09510-02-20	R09516-06-29
R09411-03-24	R09415-01-11	R09506-08-29	R09510-02-21	R09516-06-30
R09411-03-25	R09416-02-01	R09506-08-30	R09510-03-07	R09516-06-31
R09411-03-26	R09416-02-02	R09506-08-31	R09510-03-08	R09516-06-32
R09411-03-27	R09416-02-03	R09506-08-32	R09510-03-09	R09516-06-33
R09411-03-28	R09416-02-04	R09506-08-33	R09510-03-10	R09516-06-34
R09411-03-29	R09416-02-05	R09506-08-34	R09510-03-11	R09516-06-35
R09411-03-30	R09416-02-06	R09506-08-35	R09510-03-12	R09516-06-36
R09411-03-31	R09416-02-07	R09506-08-36	R09510-03-13	R09516-06-37
R09411-03-32	R09416-02-09	R09506-08-37	R09510-03-14	R09516-06-38
R09411-03-33	R09416-02-10	R09506-08-38	R09510-03-15	R09516-06-39
R09411-03-34	R09416-02-11	R09506-08-39	R09510-03-16	R09516-06-40
R09411-03-35	R09416-02-12	R09506-08-40	R09510-03-17	R09516-06-41
R09411-03-36	R09416-02-13	R09506-08-41	R09510-04-01	R09516-06-42
R09411-04-01	R09416-02-14	R09506-08-42	R09510-04-02	R09516-06-43
R09411-04-02	R09416-02-15	R09506-08-43	R09510-04-03	R09516-06-44
R09411-04-03	R09416-02-16	R09506-08-44	R09510-04-04	R09516-06-45
R09411-04-04	R09416-02-18	R09506-08-45	R09510-04-05	R09516-06-46
R09411-04-05	R09416-03-01	R09506-08-46	R09510-04-06	R09516-06-47
R09411-04-06	R09416-03-02	R09506-08-47	R09510-04-09	R09516-06-48
R09411-04-07	R09416-03-03	R09506-08-48	R09510-04-10	R09516-06-49
R09411-04-08	R09416-03-04	R09506-08-49	R09510-04-11	R09516-06-50
R09411-04-09	R09416-03-05	R09506-08-50	R09510-04-12	R09516-06-51
R09411-04-10	R09416-03-06	R09506-08-62	R09510-04-13	R09516-06-52
R09411-05-01	R09416-03-07	R09506-08-70	R09510-04-15	R09516-06-53
R09411-05-02	R09416-03-08	R09506-08-71	R09510-04-16	R09516-06-54
R09411-05-03	R09416-03-09	R09506-08-72	R09510-04-17	R09516-06-55
R09411-05-04 R09411-05-05	R09416-03-10 R09416-03-11	R09506-08-73 R09506-08-74	R09510-04-18 R09510-04-19	R09516-06-56
R09411-05-06	R09416-03-11	R09506-08-75	R09510-04-19	R09516-06-57 R09516-06-58
R09411-05-07		R09506-08-76	R09510-04-20	R09516-06-59
R09411-05-07	R09416-03-13A R09416-03-13B	R09506-08-77	R09510-04-21	R09516-06-59
R09411-05-09	R09416-03-13B	R09506-08-78	R09510-04-22	R09516-07-02
R09411-05-10	R09416-03-14	R09506-09-01	R09510-04-24	R09516-07-03
R09411-05-11	R09416-03-24	R09506-09-02	R09510-04-27	R09516-07-04
R09411-05-12	R09416-03-26	R09506-09-03	R09510-04-29	R09516-07-06
R09411-05-13	R09416-03-27	R09506-09-04	R09510-04-30	R09516-07-07
R09411-05-14	R09416-03-29	R09506-09-05	R09510-04-31	R09516-07-08
R09411-05-15	R09416-03-30	R09506-09-06	R09510-04-32	R09516-07-09
R09411-05-16	R09416-04-01	R09506-09-07	R09510-04-33	R09516-07-11
R09411-05-17	R09416-04-04	R09506-09-08	R09510-04-34	R09516-07-12
R09411-05-18	R09416-04-05	R09506-09-09	R09510-04-35	R09516-07-13
R09411-05-19	R09416-04-08	R09506-10-01	R09510-04-40	R09516-07-14
R09411-05-20	R09416-04-09	R09506-10-02	R09510-04-41	R09516-07-15
R09411-05-21	R09416-04-10	R09506-10-03	R09510-04-42	R09516-07-16
R09411-05-22	R09416-04-11	R09506-10-04	R09510-04-43	R09516-07-17
R09411-05-23	R09416-04-12	R09506-10-05	R09510-04-44	R09516-07-18
R09411-05-24	R09416-04-13	R09506-10-06	R09510-04-49	R09516-07-19
R09411-05-25	R09416-04-14	R09506-10-07	R09510-04-50	R09516-07-20
R09411-05-26	R09416-04-15	R09506-10-08	R09510-04-51	R09516-07-21
R09411-05-27	R09416-04-16	R09506-10-09	R09510-04-52	R09516-07-22

R09411-05-28	R09416-04-17	R09506-10-10	R09510-04-53	R09516-07-23
R09411-05-29	R09416-04-18	R09506-10-11	R09510-04-54	R09516-07-24
R09411-05-30	R09416-04-19	R09506-10-12	R09510-04-55	R09516-07-25
R09411-05-31	R09416-04-21	R09506-10-13	R09510-04-56	R09516-07-26
R09411-05-32	R09416-04-22	R09506-10-14	R09510-04-57	R09516-07-31
R09411-05-33	R09416-04-23	R09507-01-01	R09510-04-58	R09516-08-02
R09411-05-34	R09416-04-24	R09507-01-02	R09510-04-59	R09516-08-03
R09411-05-35	R09416-04-25	R09507-01-03	R09510-04-60	R09516-08-04
R09411-05-36	R09416-04-26	R09507-01-04	R09510-04-61	R09516-08-05
R09411-05-37	R09416-04-27	R09507-01-05	R09510-04-62	R09516-08-06
R09411-05-38	R09416-04-28	R09507-01-06	R09510-04-63	R09516-08-07
R09411-05-39	R09416-04-29	R09507-01-07	R09510-04-64	R09516-08-08
R09411-05-40	R09416-04-32	R09507-01-08	R09510-06-01	R09516-08-09
R09411-05-41	R09416-04-33	R09507-01-09	R09510-06-02	R09516-08-10
R09411-05-42	R09416-04-34	R09507-01-10	R09510-06-04	R09516-08-11
R09411-05-43	R09416-04-35	R09507-01-11	R09510-06-05	R09516-08-12
R09411-05-44	R09416-04-36	R09507-01-12	R09510-06-06	R09516-08-13
R09411-05-45	R09416-04-37	R09507-01-13	R09510-06-08	R09516-08-14
R09411-05-46	R09416-04-38	R09507-01-14	R09510-06-09	R09516-08-15
R09411-05-47	R09416-04-39	R09507-01-15	R09510-06-10	R09516-08-16
R09411-05-48	R09416-04-40	R09507-01-16	R09510-06-11	R09516-08-17
R09411-05-49	R09416-04-41	R09507-01-17	R09510-06-16	R09516-08-18
R09411-05-50	R09416-04-42	R09507-01-18	R09510-06-17	R09516-08-19
R09411-05-51	R09416-04-43	R09507-01-19	R09511-01-01	R09516-08-20
R09411-05-52	R09416-04-44	R09507-01-20	R09511-01-02	R09516-08-21
R09411-05-53	R09416-04-45	R09507-01-21	R09511-01-03	R09516-08-22
R09411-05-54	R09416-04-49	R09507-01-22	R09511-01-04	R09516-08-23
R09411-05-55	R09416-04-50	R09507-02-01	R09511-01-05	R09516-08-24
R09411-05-56	R09416-04-51	R09507-02-02	R09511-01-06	R09516-08-25
R09411-05-57	R09416-04-52	R09507-02-03	R09511-01-07	R09516-08-26
R09411-05-58	R09501-03-07	R09507-02-04	R09511-01-08	R09516-09-04
R09411-05-59	R09502-01-02	R09507-02-05	R09513-01-02	R09516-09-05
R09411-05-61	R09502-01-03	R09507-02-06	R09513-01-04	R09516-09-06
R09411-05-62	R09502-01-05	R09507-02-07	R09513-01-05	R09516-09-07
R09411-05-63	R09502-01-06	R09507-02-08	R09513-01-07	R09516-09-08
R09411-05-64	R09502-01-07	R09507-02-09	R09513-01-13	R09516-09-09
R09411-05-65	R09502-01-09	R09507-02-10	R09513-01-14	R09516-09-10
R09411-05-66	R09502-01-11	R09507-02-11	R09513-01-15	R09516-09-11
R09411-05-67	R09502-01-12	R09507-02-12	R09513-01-16	R09516-09-12
R09411-05-68	R09502-01-13	R09507-02-13	R09513-01-17	R09516-10-01
R09411-05-69	R09502-01-14	R09507-02-14	R09513-01-18	R09613-01-02
R09411-05-70	R09502-01-15	R09507-02-15	R09513-01-19	R09613-01-03
R09412-01-02	R09502-01-16	R09507-02-16	R09513-02-01	R09613-01-04
R09412-01-03	R09502-01-18	R09507-02-17	R09514-01-01	R09613-01-05
R09412-01-04	R09502-01-19	R09507-02-18	R09515-01-01	R09613-01-06
R09412-01-05	R09502-01-32	R09507-02-19	R09515-01-02	R09613-01-07
R09412-01-06	R09502-01-33	R09507-02-20	R09515-01-03	R09613-01-08
R09412-01-07	R09502-01-34	R09507-02-21	R09515-01-04	R09613-01-09
R09412-01-08	R09502-01-35	R09507-02-22	R09515-01-05	R09613-01-10
R09412-01-09	R09502-01-38	R09507-02-23	R09515-01-06	R09613-01-11
R09412-01-10	R09502-01-39	R09507-02-24	R09515-01-07	R09613-01-12
R09412-01-11	R09502-01-40	R09507-02-25	R09515-01-08	R09613-01-13
R09412-01-12	R09502-01-41	R09507-02-26	R09515-01-09	R09613-01-15
R09412-01-13	R09502-02-01	R09507-02-27	R09515-01-10	R09613-01-19
R09412-01-15	R09502-02-02	R09507-03-01	R09515-01-11	R09613-01-20
R09412-01-16	R09502-02-03	R09507-03-02	R09515-01-12	R09613-01-21

D00412 01 17	D00502 02 04	D00507 02 02	D00515 01 12	D00642 04 22
R09412-01-17 R09412-01-18	R09502-02-04	R09507-03-03	R09515-01-13	R09613-01-22
R09412-01-18	R09502-02-05 R09502-02-06	R09507-03-04	R09515-01-14 R09515-01-15	R09613-01-23 R09613-01-24
R09412-01-19	R09502-02-06 R09502-02-07	R09507-03-05	R09515-01-15	R09613-01-25
R09412-01-20	R09502-02-07	R09507-03-06 R09507-04-01	R09515-01-16	R09613-01-25
R09412-01-21	R09502-02-08		R09515-01-17	
R09412-01-22	R09502-02-09 R09502-02-10	R09507-04-02	R09515-01-16	R09613-01-27
R09412-01-23	R09502-02-10	R09507-04-03 R09507-04-04	R09515-01-19	R09613-01-28 R09613-01-29
R09412-01-24 R09412-01-25	R09502-02-11	R09507-04-04	R09515-01-20	R09613-01-29
R09412-01-25	R09502-02-12	R09507-04-06	R09515-01-21	R09613-01-30
R09412-02-01	R09502-02-13	R09507-04-06 R09507-04-07	R09515-01-23	R09613-03-01
R09412-02-02	R09502-02-14	R09507-04-07	R09515-01-23	R09613-03-01
R09412-02-05	R09502-02-15	R09507-04-09	R09515-01-25	R09613-03-02
R09412-04-01	R09502-02-10	R09507-04-10	R09515-01-26	R09613-03-03
R09412-04-01	R09502-02-17	R09509-04-01	R09515-01-20	R09613-04-01
R09412-04-03	R09502-02-18	R09509-04-01	R09515-01-28	R09613-04-02
R09412-04-04	R09502-02-19	R09509-04-02	R09515-01-29	R09613-04-04
R09412-04-05	R09502-02-20	R09509-04-04	R09515-01-29	R09613-04-04 R09613-05-25
R09412-04-06	R09502-03-01	R09509-04-05	R09515-02-01	R09613-05-26
R09412-04-07	R09502-03-01	R09509-04-06	R09515-02-02	R09613-05-26 R09613-05-27
R09412-05-01	R09502-03-02	R09509-04-07	R09515-02-04	R09613-09-10
R09412-05-02	R09502-03-04	R09509-04-08	R09515-02-04	R09613-09-10
R09412-05-02	R09506-01-01	R09509-04-09	R09515-02-06	R09613-09-11
R09412-05-04	R09506-01-01	R09509-04-09	R09515-02-00	R09613-09-12
R09412-05-05	R09506-01-02	R09509-04-10	R09515-02-07	R11901-01-01
R09412-05-03	R09506-01-03	R09509-04-11	R09515-02-09	R11901-01-01
R09412-06-02	R09506-01-04	R09509-04-12	R09515-02-09	R11902-03-10
R09412-06-03	R09506-01-06	R09509-04-14	R09515-02-10	R11903-01-01
R09412-06-04	R09506-01-07	R09509-04-15	R09515-02-11	R11903-01-02
R09412-06-05	R09506-01-08	R09509-04-16	R09515-02-12	R11903-01-03
R09412-06-06	R09506-01-09	R09509-04-17	R09515-02-14	R11903-01-04
R09412-06-07	R09506-01-10	R09509-04-18	R09515-02-15	R11903-01-05
R09412-06-08	R09506-01-11	R09509-05-01	R09515-02-16	R11903-01-07
R09412-06-09	R09506-01-12	R09509-06-01	R09515-02-17	R11903-01-08
R09412-07-01	R09506-01-13	R09509-06-02	R09515-02-18	R11903-01-09
R09412-07-02	R09506-01-14	R09509-06-03	R09515-02-19	R11903-01-10
R09412-07-03	R09506-01-15	R09509-06-04	R09515-02-20	R11903-01-11
R09412-07-04	R09506-01-16	R09509-06-05	R09515-02-21	R11903-01-12
R09412-07-05	R09506-01-17	R09509-06-06	R09515-02-22	R11903-03-01
R09412-07-06	R09506-01-18	R09509-06-11	R09515-02-23	R11903-03-02
R09412-07-07	R09506-01-19	R09509-06-12	R09515-02-24	R11903-03-03
R09412-07-08	R09506-01-20	R09509-07-01	R09515-02-25	R11903-03-04
R09412-07-09	R09506-01-21	R09509-07-02	R09515-02-26	R11903-03-05
R09412-07-10	R09506-01-22	R09509-07-03	R09515-02-27	R11903-03-06
R09412-07-11	R09506-02-01	R09509-07-04	R09515-02-28	R11903-03-07
R09412-07-15	R09506-02-02	R09509-07-05	R09515-02-29	R11903-03-08
R09412-07-17	R09506-02-03	R09509-07-07	R09515-02-30	R11903-03-09
R09412-07-18	R09506-02-04	R09509-07-08	R09515-02-31	R11903-03-10
R09412-07-19	R09506-02-05	R09509-07-09	R09515-02-32	R11903-03-11
R09412-07-20	R09506-02-06	R09509-07-10	R09515-02-33	R11903-03-12
R09412-07-21	R09506-02-07	R09509-07-11	R09515-02-34	R11903-03-13
R09412-07-22	R09506-02-08	R09509-07-12	R09515-02-35	R11903-03-14
R09412-07-23	R09506-02-09	R09509-07-13	R09515-02-36	R11903-03-15
R09412-07-24	R09506-02-10	R09509-07-14	R09515-02-37	R11903-03-16
R09412-07-25	R09506-02-11	R09509-07-15	R09515-03-01	R11903-03-17
R09412-07-26	R09506-02-12	R09509-07-18	R09515-03-02	R11903-03-30

R09412-27-27	R09506-03-01	R09509-07-19	R09515-03-03	R11903-03-31
R09412-07-28	R09506-03-02	R09509-07-20	R09515-03-04	R11903-03-32
R09412-07-29	R09506-03-03	R09509-07-21	R09515-03-05	R11903-03-33
R09412-07-30	R09506-04-01	R09509-07-22	R09515-03-06	R11903-03-34
R09412-07-31	R09506-04-02	R09509-07-23	R09515-03-07	R11903-03-35
R09412-07-32	R09506-04-03	R09509-07-24	R09515-03-08	R11903-03-36
R09412-07-33	R09506-04-04	R09509-07-25	R09515-03-09	R11903-03-37
R09412-07-34	R09506-04-05	R09509-07-26	R09515-03-10	R11903-03-38
R09412-07-35	R09506-04-06	R09509-08-01	R09515-03-11	R11903-03-39
R09412-07-36	R09506-04-07	R09509-08-02	R09515-03-12	R11903-03-40
R09412-07-37	R09506-04-08	R09509-08-03	R09515-03-13	R11903-03-41
R09412-08-01	R09506-04-09	R09509-08-04	R09515-03-14	R11903-03-42
R09412-08-02	R09506-04-10	R09509-08-05	R09515-03-15	R11903-03-43
R09412-08-03	R09506-04-11	R09509-08-06	R09515-03-16	R11903-03-44
R09412-08-05	R09506-04-12	R09509-08-07	R09515-03-17	R11903-03-45
R09412-08-06	R09506-04-13	R09509-09-01	R09515-03-24	R11903-04-07
R09412-08-07	R09506-04-14	R09509-09-02	R09515-03-25	R12002-01-05
R09412-08-08	R09506-04-15	R09509-09-03	R09515-03-26	R12002-01-07
R09412-08-09	R09506-04-16	R09509-09-06	R09515-03-27	R12002-01-13
R09412-08-10	R09506-04-17	R09509-09-08	R09515-03-28	R12002-01-15
R09412-08-11	R09506-04-18	R09509-09-10	R09515-03-29	R12002-01-17
R09412-08-12	R09506-04-19	R09509-09-11	R09515-03-30	R12002-01-18
R09412-08-13	R09506-04-20	R09509-09-12	R09515-03-31	R12002-01-19
R09412-08-14	R09506-04-21	R09509-09-13	R09515-03-32	R12002-01-20
R09412-08-15	R09506-04-22	R09509-09-16	R09515-03-33	R12002-01-21
R09412-08-16	R09506-04-23	R09509-09-17	R09515-03-34	R12002-01-22
R09412-08-17	R09506-04-24	R09509-09-18	R09515-03-35	R12002-01-23
R09412-08-18	R09506-04-25	R09509-10-01	R09515-03-36	R12002-01-24
R09412-08-19	R09506-04-26	R09509-10-02	R09515-03-37	R12002-01-30
-	•			•

## Exhibit E

TMS Numbers of property rezoned from RM-HD to CC-1 zoning:

R11904-01-15	R11904-01-17		

Exhibit F

TMS Numbers of property rezoned from MH to CC-1 zoning:

R09412-02-03	R09416-01-01	R09502-01-08	R09505-03-10	R09510-03-04
R09412-03-01	R09416-03-15	R09502-01-30	R09505-03-13	R09510-03-05
R09412-03-02	R09416-03-16	R09502-01-31	R09505-03-14	R09510-03-06
R09412-03-03	R09416-03-17	R09502-01-36	R09505-03-18	R09510-03-18
R09412-03-04	R09416-03-18	R09502-01-37	R09505-04-01	R09510-03-19
R09412-03-07	R09416-03-19	R09505-03-05	R09509-09-14	R09510-05-07
R09412-03-08	R09416-03-20	R09505-03-06	R09509-09-15	R09510-05-08
R09412-03-09	R09416-03-21	R09505-03-07	R09510-03-01	
R09412-03-10	R09416-03-22	R09505-03-08	R09510-03-02	
R09412-03-11	R09502-01-01	R09505-03-09	R09510-03-03	

## Exhibit G

## TMS Numbers of property rezoned from OI to CC-1 zoning:

R09501-03-02	R09501-03-04	R09501-03-06	R09510-04-45	R11903-04-01
R09501-03-03	R09501-03-05	R09501-03-09		

## Exhibit H

TMS Numbers of property rezoned from NC to CC-1 zoning:

R09404-01-01	R09404-01-02		

## Exhibit I

TMS Numbers of property rezoned from GC to CC-1 zoning:

R09403-02-11	R09509-03-02	R09510-04-46	R09510-04-47	R09510-04-48
R09509-03-01	R09509-03-03			

Exhibit J

TMS Numbers of property rezoned from M-1 to CC-1 zoning:

R09414-01-02	R09416-04-53	R09416-04-55	R11901-01-02	R11904-01-19
R09414-01-03	R09416-04-54	R11804-01-01	R11901-01-03	

## Exhibit K

TMS Numbers of property rezoned from LI to CC-1 zoning:

R09516-09-13	R09613-12-01	R11904-01-10	R12002-01-06	

 $\label{eq:expectation} Exhibit \, L$  TMS Numbers of property rezoned from PDD to CC-1 zoning:

R09404-02-03 R09407-01-05	R09408-01-03	R09411-01-35	R09600-03-03
---------------------------	--------------	--------------	--------------

## Exhibit M

TMS Numbers of property rezoned from RU to CC-2 zoning:

R09503-01-08	R09600-02-14		

## Exhibit N

TMS Numbers of property rezoned from RS-LD to CC-2 zoning:

R09504-04-05		

## Exhibit O

## TMS Numbers of property rezoned from NC to CC-2 zoning:

R09504-04-01	R09504-04-06	R09504-05-08	R09504-05-10	R09504-05-11
R09504-04-02	R09504-04-07			

Exhibit P

TMS Numbers of property rezoned from RU to CC-3 zoning:

R09308-04-01	R09406-01-01	R09406-01-03	R09407-01-04	R09507-05-01
R09402-03-02	R09406-01-02	R09406-02-01	R09410-01-02	R11903-04-03
R09402-03-03				

## Exhibit Q

## TMS Numbers of property rezoned from RS-HD to CC-3 zoning:

R09405-03-01	R09405-03-04	R09405-03-13	R09405-04-03	R11903-04-04
R09405-03-02	R09405-03-10	R09405-03-14	R09405-04-04	R11903-04-07
R09405-03-03	R09405-03-11	R09405-03-15	R09405-04-08	

Exhibit R

TMS Numbers of property rezoned from GC to CC-3 zoning:

R09308-03-01	R09405-02-03	R09405-03-08	R09405-04-02	R09405-08-01
R09308-03-02 R09308-03-03 R09405-02-02	R09405-03-05 R09405-03-06 R09405-03-07	R09405-03-09 R09405-04-01	R09405-04-05 R09405-04-06	R09405-08-02 R09409-01-16

#### Exhibit S

## TMS Numbers of property rezoned from M-1 to CC-3 zoning:

R09312-01-01	R09405-07-02	R09405-07-04	R09409-01-13	R11903-04-05
R09405-02-04	R09405-07-03	R09409-01-02	R09409-01-15	R11903-04-06
R09405-07-01				

## Exhibit T

TMS Numbers of property rezoned from PDD to CC-3 zoning:

R09402-03-01		

 $\label{eq:example_example} Exhibit~U$  TMS Numbers of property rezoned from M-1 to CC-4 zoning:

R09312-01-03	R09409-01-11	R09413-01-06	R11903-05-05	R11904-02-03
R09312-01-04	R09409-01-12	R09413-01-07	R11903-05-06	R11904-02-04
R09409-01-03	R09409-01-14	R09413-01-08	R11903-05-07	R11904-02-05
R09409-01-04	R09409-01-18	R09413-01-09	R11903-05-08	R11904-02-06
R09409-01-05	R09409-01-19	R09413-01-10	R11903-05-09	R11907-01-01
R09409-01-07	R09409-01-20	R09413-01-11	R11903-05-11	R11907-01-03
R09409-01-08	R09409-01-23	R11903-05-01	R11904-01-13	
R09409-01-09	R09409-01-24	R11903-05-02	R11904-02-01	
R09409-01-10	R09409-01-25	R11903-05-03	R11904-02-02	

Exhibit V

TMS Numbers of property rezoned from LI to CC-4 zoning:

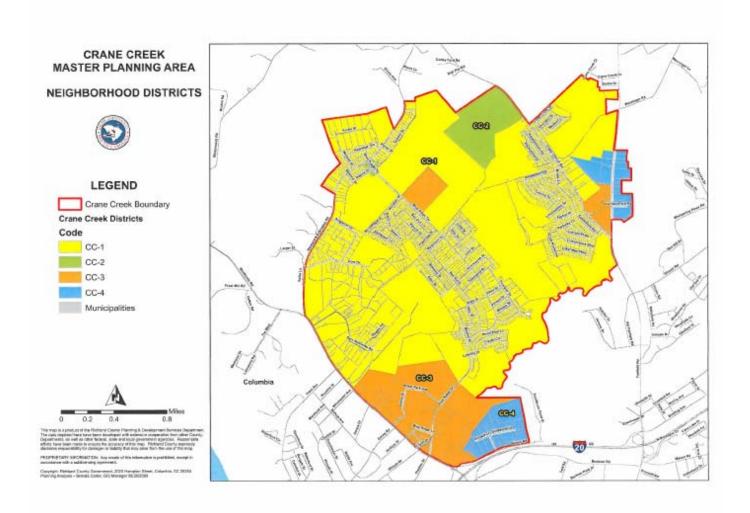
R09409-01-17	R11904-01-01	R11904-01-02	R11904-01-03	R11904-01-08

## Exhibit W

TMS Numbers of property rezoned from HI to CC-4 zoning:

R11904-01-09	R11904-01-11	R11904-01-12	

Exhibit X



# STATE OF SOUTH CAROLINA COUNTY COUNCIL FOR RICHLAND COUNTY ORDINANCE NO. \_\_\_\_-10HR

AN ORDINANCE AMENDING THE RICHLAND COUNTY CODE OF ORDINANCES, CHAPTER 26, LAND DEVELOPMENT; ARTICLE V, ZONING DISTRICTS AND DISTRICT STANDARDS; SECTION 26-141, TABLE OF PERMITTED USES WITH SPECIAL REQUIREMENTS, AND SPECIAL EXCEPTIONS; "INSTITUTIONAL, EDUCATIONAL AND CIVIC USES" OF TABLE 26-V-2.; SO AS TO CORRECTLY REFLECT THAT SCHOOLS, INCLUDING PUBLIC AND PRIVATE, ARE PERMITTED IN THE M-1 ZONING DISTRICT.

Pursuant to the authority granted by the Constitution and the General Assembly of the State of South Carolina, BE IT ENACTED BY THE RICHLAND COUNTY COUNCIL:

<u>SECTION I.</u> The Richland County Code of Ordinances; Chapter 26, Land Development; Article V, Zoning Districts and District Standards; Section 26-141, Table of Permitted Uses, Permitted Uses with Special Requirements, and Special Exceptions; "Institutional, Educational and Civic Uses" of Table 26-V-2.; is hereby amended to read as follows:

(ORDINANCE CONTINUES ON NEXT PAGE)

USE TYPES	TROS	RU	RR	RS-E	RS-	RS-	RS-	MH	RM-	RM-	IO	NC	RC	ЭS	M-1	ΓI	HI
					$\Gamma D$	MD	HD		MD	HD							
Institutional, Educational																	
and Civic Uses																	
Ambulance Services,		Ь	Ь	Ь	Ь	Ь	Ь	Ь	Ь	Ь	Ь	Ь	Ь	Ь	Ь	Ь	Ь
Emergency																	
Ambulance Services,											Ь		Ь	Ь	Ь	Ь	
Transport																	
Animal Shelters														SR	SR	SR	
Auditoriums, Coliseums,											Ь			Ь	Ь	Ь	
Stadiums																	
Bus Shelters/Bus Benches	SR	SR	SR	SR	SR	SR	SR	SR	SR	SR	SR	SR	SR	SR	SR	SR	SR
Cemeteries, Mausoleums											SR	SR	SR	SR	SR	SR	SR
Colleges and Universities											Ь		Ь	Ь			
Community Food Services											Ь	Ь	Ь	Ь	Ь	Ь	
Correctional Institutions		SE													Ь	SE	SE
Courts											P	Ь	Ь	Ь			
Day Care, Adult, Home Occupation (5 or Fewer)		SR	SR	SR	SR	SR	SR	SR	SR	SR	SR			SR			
Day Care Centers, Adult		SR									SR	SR	SR	SR	SR		
Day Care, Child, Family Day		SR	SR	SR	SR	SR	SR	SR	SR	SR	SR			SR			
Care, Home Occupation (5 or Fewer)																	
Day Care, Child, Licensed		SR									SR	SR	SR	SR	SR		
Center																	
Fire Stations		Ь	Ь	Ь	Ь	Ь	Ь	Ь	Ь	Ь	Ь	Ь	Ь	Ь	Ь	Ь	Ь
Government Offices											Ь	Ь	Ь	Ь	Ь	Ь	

Hospitals										Ь		Ь	Ь			
Individual and Family Services Not Otherwise Listed										Ь	Ь	Ь	Ь	Ь		
Libraries	SR	Ь	Ь	Ь	Ь	Ь										
Museums and Galleries										Ь	Ь	Ь	Ь	Ь		
Nursing and Convalescent Homes	SE	SE						Ъ	Ь	Ь	Ь	Ь	Ь			
Orphanages	SE	SE						SE	SE	Ь	Ь	Ь				
Places of Worship	SR	SR	SE	SE	SE	SE	SE	SR	SR	Ь	Ь	SR	Ь	Ь	Ь	Ь
Police Stations, Neighborhood	P	b	P	P	Ь	Ь	Ь	Ь	Ь	Ь	Ь	Ь	Ь	Ь	Ь	Ь
Post Offices										Ь	Ь	Ь	Ь	Ь	Ь	Ь
Postal Service Processing &													Ь	Ь	Ь	
Distribution																
Schools, Administrative										Ь	Ь	Ь	Ь	Ь	Ь	
Facilities																
Schools, Business, Computer										Ь	Ь	Ь	Ь	Ь	Ь	
and Management Training																
Schools, Fine Arts Instruction										Ь	Ь	P	Ь	Ь	Ь	
Schools, Junior Colleges										Ь	Ь	Ь	Ь	Ь	Ь	
Schools, Including Public and	SR	Ь	Ь	Ь	Ь	SE P										
Private, Having a Curriculum																
Similar to Those Given in																
Public Schools)																
Schools, Technical and Trade										Ь	Ь	Ь	Ь	Ь	Ь	
(Except Truck Driving)																
Schools, Truck Driving													P	Ь	Ь	Ь
Zoos and Botanical Gardens	SE									SE		SE	SR	SR		

	n, subsection, or clause of this ordinance shall be ise invalid, the validity of the remaining sections, d thereby.
SECTION III. Conflicting Ordinances Reconflict with the provisions of this ordinance	Repealed. All ordinances or parts of ordinances in e are hereby repealed.
SECTION IV. Effective Date. This ordinan	ice shall be enforced from and after, 2010.
	RICHLAND COUNTY COUNCIL
	BY:Paul Livingston, Chair
ATTEST THIS THE DAY	
OF, 2010.	
Michielle R. Cannon-Finch Clerk of Council	
RICHLAND COUNTY ATTORNEY'S OF	FICE
Approved As To LEGAL Form Only. No Opinion Rendered As To Content.	

Public Hearing: First Reading: Second Reading: Third Reading:

# STATE OF SOUTH CAROLINA COUNTY COUNCIL FOR RICHLAND COUNTY ORDINANCE NO. \_\_\_\_-10HR

AN ORDINANCE AMENDING THE RICHLAND COUNTY CODE OF ORDINANCES, CHAPTER 26, LAND DEVELOPMENT; ARTICLE V, ZONING DISTRICTS AND DISTRICT STANDARDS; SECTION 26-141, TABLE OF PERMITTED USES WITH SPECIAL REQUIREMENTS, AND SPECIAL EXCEPTIONS; "BUSINESS, PROFESSIONAL AND PERSONAL SERVICES" OF TABLE 26-V-2.; AND ARTICLE VI, SUPPLEMENTAL USE STANDARDS; SECTION 26-151, PERMITTED USES WITH SPECIAL REQUIREMENTS; SO AS TO ALLOW "BED AND BREAKFAST HOMES/INNS" AS A PERMITTED USE WITH SPECIAL REQUIREMENTS IN THE RU RURAL, OI OFFICE AND INSTITUTIONAL, NC NEIGHBORHOOD COMMERCIAL, AND GC GENERAL COMMERCIAL ZONING DISTRICTS; AND TO REMOVE "BED AND BREAKFAST HOMES/INNS" FROM THE M-1 ZONING DISTRICT.

Pursuant to the authority granted by the Constitution and the General Assembly of the State of South Carolina, BE IT ENACTED BY THE RICHLAND COUNTY COUNCIL:

<u>SECTION I.</u> The Richland County Code of Ordinances; Chapter 26, Land Development; Article V, Zoning Districts and District Standards; Section 26-141, Table of Permitted Uses, Permitted Uses with Special Requirements, and Special Exceptions; "Business, Professional and Personal Services" of Table 26-V-2.; is hereby amended to read as follows:

(ORDINANCE CONTINUES ON NEXT PAGE)

USE TYPES	TROS	RU	RR	RS-E	RS-	RS-	RS-	MH	RM-	RM-	10	NC	RC	ЭĐ	M-1	LI	HI
					$\mathbf{LD}$	MD	HD		MD	HD							
Business, Professional and Personal																	
Services																	
Accounting, Tax Preparation,											Ь	Ь	Ь	Ь	Ь	Ь	
Bookeeping, and Payroll Services																	
Advertising, Public Relations, and											Ь	Ь	Ь	Ь	Ь		
Related Agencies																	
Automatic Teller Machines											Ь	Ь	Ь	Ь	Ь	Ь	Ь
Automobile Parking (Commercial)											Ь	Ь	Ь	Ь	Ь	Ь	Ь
Automobile Rental or Leasing														Ь	Ь	Ь	Ь
Automobile Towing, Not Including Storage													Ь	Ь	Ь	Ь	Ь
Automobile Towing, Including Storage															Ь	Ь	Ь
Services																	
Banks, Finance, and Insurance Offices											Ь	SR	SR	Ь	Ь	Ь	
Barber Shops, Beauty Salons, and		SR							SR	SR	Ь	Ь	Ь	Ь	Ь	Ь	
Dod and Duralfact Homes/Inne		DCD	CD						CD	CD	DCD	DCD	CD D	DCD	Q		
Ded alla Dicaniast Hollies/Illins		T OIN	NC						NC	NC	TC1	TOT		T E	Ļ		
Body Piercing Facilities														SR			
Building Maintenance Services, Not Otherwise Listed														Ь	Ь	Д	Ъ
Car and Light Truck Washes (See also Truck Washes)													SR	Ь	Ь	Ь	Ь
Carpet and Upholstery Cleaning Services														Ь	Ь	Ь	Ь
Computer Systems Design and Related Services											Ь	Ь	Ь	Ь	Ь	Ь	Ь
Clothing Alterations/Repairs; Footwear Repairs											Ы	Ь	Ь	Ь	Ь		
Construction, Building, General Contracting, with Outside Storage															SR	SR	Ь
Construction, Building, General Contracting, without Outside Storage											Ь	Ь	Ь	Ь	Ь	Ь	Ь

	TROS	RU	RR	RS-E	RS-	RS-	RS-	MH	RM-	RM-	OI	NC	RC	ЭS	M-1	П	HI
					$\mathbf{LD}$	MD	HD		MD	HD							
Construction, Heavy, with Outside Storage															SR	SR	Ь
Construction, Heavy, without Outside Storage															Ь	Ь	Ь
Construction, Special Trades, with Outside Storage															SR	SR	Ь
Construction, Special Trades, without Outside Storage											Ь	Ь	Ь	Ь	Ь	Ь	Ь
Employment Services											Ь	Ь	Ь	Ь	Ь	Ь	
Engineering, Architectural, and Related Services											Ь	А	Ь	А	Д	Ъ	
Exterminating and Pest Control Services													Ь	Ь	Ь	Ь	
Funeral Homes and Services											Ь	Ь	Ь	Ь	Ь	Ь	
Furniture Repair Shops and Upholstery													Ь	Ь	Ь	Ь	Ь
Hotels and Motels													Ь	Ь	Ь	Ь	
Janitorial Services													Ь	Ь	Ь	Ь	Ь
Kennels		SR									SR		SR	SR	SR	SR	
Landscape and Horticultural Services		Ь												P	Ь	Ь	
Laundromats, Coin Operated												Ь	Ь	Ь	Ь	Ь	
Laundry and Dry Cleaning Services, Non-Coin Operated											Ь	Ь	Ь	Ь	Ь	Ь	Ь
Legal Services (Law Offices, Etc.)											Ь	Ь	Ь	P	Ь		
Linen and Uniform Supply														Ь	Ь	Ь	Ь
Locksmith Shops												Ь	Ь	Ь	Ь		
Management, Scientific, and Technical Consulting Services											Ь	Ь	Ь	Ь	Ь	Ь	
Massage Therapists											Ь	Ь	Ь	Ь	Ь		
Medical/Health Care Offices											Ь	Ь	Ь	Ь	Ь		
Medical, Dental, or Related Laboratories						_					Ь	Ь	Ь	Ь	Ь	Ь	
Motion Picture Production/Sound Recording														Ь	Ь	Ь	

USE TYPES	TROS	RU	RR	RS-E	RS-	RS-	RS-	MH	RM-	RM-	Ю	NC	RC	CC	M-1	LI	HI
					$\Gamma D$	MD	HD		MD	HD							
Office Administrative and Support Services, Not Otherwise Listed											Ь	Ь	Ь	Ь	Ь	Ь	
Packaging and Labeling Services											Ь	Ь	Ь	Ь	Ь	Ь	Ь
Pet Care Services (Excluding Veterinary Offices and Kennels)											Ь	SR	SR	Ь	Ь	Ь	
Photocopying and Duplicating Services											Ь	Ь	Ь	Ь	Ь	Ь	Ь
Photofinishing Laboratories											Ь	Ь	Ь	Ь	Ь	Ь	Ь
Photography Studios											Ь	Ь	Ь	Ь	Ь		
Picture Framing Shops											Ь	Ь	Ь	Ь	Ь		
Professional, Scientific, and Technical Services, Not Otherwise Listed											Ь	Ь	Ь	Ь	Ь	Ь	
Publishing Industries														Ь	Ь	Ь	Ь
Real Estate and Leasing Offices											Ь	Ь	Ь	Ь	Ь		
Recreational Vehicle Parks and Recreation Camps		SR															
Rental Centers, with Outside Storage														SR	Ь	Ь	Ь
Rental Centers, without Outside Storage													Ь	Ь	Ь	Ь	Ь
Repair and Maintenance Services, Appliance and Electronics													SR	SR	SR	SR	Ь
Repair and Maintenance Services, Automobile, Major															Ь	Ь	Ь
Repair and Maintenance Services, Automobile, Minor													Ь	Ь	Ь	Ь	Ь
Repair and Maintenance Services, Boat and Commercial Trucks, Large															Ь		Ъ
Repair and Maintenance Services, Boat and Commercial Trucks, Small															Ь	Ь	Ь
Repair and Maintenance Services, Commercial and Industrial Equipment															Ь	Ь	Ь
Repair and Maintenance Services, Home and Garden Equipment														Ь	Ь	Ь	

USE TYPES	TROS	RU	RR	RS-E	RS-	RS-	RS- HD	МН	RM-	RM-	10	NC	RC	CC	M-1	LI	HI
Repair and Maintenance Services, Personal and Household Goods												Ь	Ь	Ь	Ь	Ь	
Repair and Maintenance Services, Television, Radio, or Other Consumer Electronics												Д	Ь	Ъ	Д	<u>a</u>	
Research and Development Services											SR			Ь	Ь	Ь	Ь
Security and Related Services														Ь	Ь	Ь	
Septic Tank Services													Ь		Ь		Ь
Tanning Salons												Ь	Ь	Ь	Ь		
Tattoo Facilities														Ь			
Taxidermists													Ь	Ь	Ь	Ь	
Theaters, Live Performances														Ь	Ь		
Theaters, Motion Picture, Other Than Drive-Ins												SE	Ь	Ь	Ь	Ь	
Theaters, Motion Picture, Drive-Ins													SE	SE	Ь	SE	
Tire Recapping															Ь		Ь
Travel Agencies (without Tour Buses or Other Vehicles)											Ь	Ь	Ь	Ь	Ь		
Traveler Accommodations, Not Otherwise Listed													Ь	Ь	Ь		
Truck (Medium and Heavy) Washes														Ь	Ь	Ь	Ь
Vending Machine Operators															Ь	Ь	Ь
Veterinary Services (Non-Livestock, May Include Totally Enclosed Kennels Operated in Connection with Veterinary Services)											SR	SR	Ь	Ь	Ь	Ь	
Watch and Jewelry Repair Shops											Ь	Ь	Ь	Ь	Ь		
Weight Reducing Centers											Ь	Ь	Ь	Ь	Ь		

SECTION II. The Richland County Code of Ordinances; Chapter 26, Land Development; Article VI, Supplemental Use Standards; Section 26-151, Permitted Uses with Special Requirements; Subsection (b) Permitted uses with special requirements listed by zoning district; Paragraph (10) Bed and Breakfast Homes/Inns.; is hereby amended to read as follows:

> Bed and Breakfast Homes/Inns - (RU, RR, RM-MD, RM-HD, OI, NC, (10)RC, GC)

SECTION III. The Richland County Code of Ordinances; Chapter 26, Land Development; Article VI, Supplemental Use Standards; Section 26-151, Permitted Uses with Special Requirements; Subsection (c) Standards; Subparagraph (10) Bed and Breakfast Homes/Inns; Clause a; is hereby amended to read as follows:

> Use districts: Rural; Rural Residential; Residential, Multi-Family, a. Medium Density; Residential, Multi-Family, High Density; Office and Institutional; Neighborhood Commercial; Rural Commercial; General Commercial.

SECTION IV. The Richland County Code of Ordinances; Chapter 26, Land Development; Article VI, Supplemental Use Standards; Section 26-151, Permitted Uses with Special Requirements; Subsection (c) Standards; Subparagraph (10) Bed and Breakfast Homes/Inns; Clause d; is hereby amended to read as follows:

> d. The maximum number of guest rooms provided by the bed and breakfast home/inn shall be five (5) nine (9).

SECTION V. Severability. If any section, subsection, or clause of this ordinance shall be deemed to be unconstitutional or otherwise invalid, the validity of the remaining sections, subsections, and clauses shall not be affected thereby.

SECTION VI. Conflicting Ordinances Repealed. All ordinances or parts of ordinances in conflict with the provisions of this ordinance are hereby repealed.

SECTION VII	Effective Date.	This ordinance	shall be er	nforced from	and after	, 2010

ance shall be enforced from and after
RICHLAND COUNTY COUNCIL
BY:
Paul Livingston, Chair

ATTEST THIS THE	_DAY
OF, 20	010
Michielle R. Cannon-Finch Clerk of Council	<u> </u>
RICHLAND COUNTY AT	ΓORNEY'S OFFICE
Approved As To LEGAL For No Opinion Rendered As To	•

March 2, 2010

First Reading: Public Hearing: Second Reading: April 27, 2010 (tentative) April 27, 2010 (tentative)

Third Reading:

# STATE OF SOUTH CAROLINA COUNTY COUNCIL FOR RICHLAND COUNTY ORDINANCE NO. \_\_\_\_-10HR

AN ORDINANCE AMENDING THE RICHLAND COUNTY CODE OF ORDINANCES; CHAPTER 26, LAND DEVELOPMENT; ARTICLE VII, GENERAL DEVELOPMENT, SITE, AND PERFORMANCE STANDARDS; SECTION 26-180, SIGNS; SUBSECTION (C), SIGNS EXEMPT FROM REGULATION; PARAGRAPH (1), GOVERNMENTAL SIGNS.

Pursuant to the authority granted by the Constitution and the General Assembly of the State of South Carolina, BE IT ENACTED BY THE RICHLAND COUNTY COUNCIL:

<u>SECTION I.</u> The Richland County Code of Ordinances, Chapter 26, Land Development; Article VII, General development, Site, and Performance Standards; Section 26-180, Signs; Subsection (c), Signs Exempt from Regulation; Paragraph (1), Governmental Signs; is hereby amended to read as follows:

(1) Governmental signs. Signs posted by various local, state, and federal agencies in the performance of their duties, such as regulatory signs, welcome signs, and traffic signs, and community gateway/identification signs located within a Richland County Neighborhood Improvement Program.

<u>SECTION II.</u> <u>Severability</u>. If any section, subsection, or clause of this ordinance shall be deemed to be unconstitutional or otherwise invalid, the validity of the remaining sections, subsections, and clauses shall not be affected thereby.

<u>SECTION III.</u> <u>Conflicting Ordinances Repealed</u>. All ordinances or parts of ordinances in conflict with the provisions of this ordinance are hereby repealed.

	<u>Effective Date.</u> , 2010.	This	ordinance	shall	be	enforced	from	and	after
			RIC	HLAN	D C	OUNTY C	OUNC	IL	
			BY:	Paul I	Livin	gston, Cha	ir		
ATTEST THIS TI	HE DAY					8			
OF	, 2010								
Michielle R. Cann	on-Finch								
Clerk of Council									

#### RICHLAND COUNTY ATTORNEY'S OFFICE

Approved As To LEGAL Form Only No Opinion Rendered As To Content

Public Hearing: April 27, 2010 (tentative) First Reading: April 27, 2010 (tentative)

Second Reading: Third Reading:

# STATE OF SOUTH CAROLINA COUNTY COUNCIL FOR RICHLAND COUNTY ORDINANCE NO. \_\_\_\_-10HR

AN ORDINANCE AMENDING THE RICHLAND COUNTY CODE OF ORDINANCES; CHAPTER 26, LAND DEVELOPMENT; ARTCLE VII, GENERAL DEVELOPMENT, SITE, AND PERFORMANCE STANDARDS; SECTION 26-181, ROAD STANDARDS; SUBSECTION (B), DESIGN STANDARDS FOR PUBLIC OR PRIVATE ROADS; PARAGRAPH (1), RIGHT-OF-WAY AND PAVEMENT WIDTHS; SUBPARAGRAPH A., MINIMUM STANDARDS; SO AS TO CORRECTLY IDENTIFY THE DEVELOPMENT REVIEW TEAM AS THE ENTITY THAT REVIEWS LAND DEVELOPMENT AND SUBDIVISIONS, AND HAS THE AUTHORITY TO REDUCE ROAD STANDARDS.

Pursuant to the authority granted by the Constitution and the General Assembly of the State of South Carolina, BE IT ENACTED BY THE RICHLAND COUNTY COUNCIL:

<u>SECTION I.</u> The Richland County Code of Ordinances, Chapter 26, Land Development; Article VII, General Development, Site, and Performance Standards; Section 26-181, Road Standards; Subsection (b), Design Standards for Public or Private Roads; Paragraph (1), Right-of-Way and Pavement Widths; Subparagraph a., Minimum Standards; is hereby amended to read as follows:

a. *Minimum standards*. Minimum rights-of-way and pavement widths shall be as follows, unless reduced by the planning commission development review team during land development or subdivision review and approval:

Road	Minimum	Minimum Pavement
Classification	ROW(ft)	Width (ft)
Rural	66	22
Minor Residential	50	21
Local Residential	50	25
Local Commercial	66	36
Collector	66	36
Industrial	80	36
Arterial	100	53

Pavement width for rural roads shall be measured from pavement edge to pavement edge. Residential, commercial, collector, and industrial roads shall measure pavement width from back-of-curb to back-of-curb or from low-point-of-valley to low-point-of-valley. The mixing of rural and any other road classification is prohibited. Roads without curb and gutter shall have a minimum right-of-way of sixty-six (66) feet, although curb and gutters shall be installed on all paved roads unless the county engineer determines that another system is acceptable.

SECTION II. Severability. If any section, subsection, or clause of this ordinance shall deemed to be unconstitutional or otherwise invalid, the validity of the remaining section subsections, and clauses shall not be affected thereby.	
SECTION III. Conflicting Ordinances Repealed. All ordinances or parts of ordinances conflict with the provisions of this ordinance are hereby repealed.	in
SECTION IV. Effective Date. This ordinance shall be enforced from and after	0.
RICHLAND COUNTY COUNCIL	
BY:Paul Livingston, Chair	
ATTEST THIS THE DAY	
OF, 2010	
Michielle R. Cannon-Finch Clerk of Council	
RICHLAND COUNTY ATTORNEY'S OFFICE	
Approved As To LEGAL Form Only No Opinion Rendered As To Content	
Public Hearing: First Reading: Second Reading: Third Reading:	

STATE OF SOUTH CAROLINA	)	A RESOLUTION OF THE
	)	RICHLAND COUNTY COUNCIL
COUNTY OF RICHLAND	)	

A RESOLUTION TO DIRECT THE PLANNING COMMISSION TO INITIATE DEVELOPMENT OF AN ORDINANCE TO ESTABLISH A ROAD IMPACT FEE PROGRAM IN RICHLAND COUNTY THAT COMPLIES WITH THE REQUIREMENTS OF THE SOUTH CAROLINA DEVELOPMENT IMPACT FEE ACT

WHEREAS, the 2035 Long Range Transportation Plan prepared by the MPO has identified \$ 1.5 billion of road improvement needs and only \$ 300 million in available revenue over the next 25 years; and

WHEREAS, Richland County's share of the <u>Long Range Transportation Plan</u> includes 81 miles of road widening projects for an estimated cost of \$ 592 million; and

WHEREAS, the State Gas Tax has not been increased since 1987 and to-date the General Assembly has refused to even consider an increase; and

WHEREAS, the General Assembly enacted Act 388 in 2006 which limits the County's ability to increase the millage rate to the Consumer Price Index for the previous year plus the percent of population increase for the previous year; and

WHEREAS, the entire MPO area of the midlands has \$ 6.5 million per year for road widening projects until after 2022; and

WHEREAS, on March 3, 2009, the County Council adopted a <u>Strategic Plan</u> which, in part, includes <u>Strategic Priority # 1: Manage Growth</u> and an objective stating: "...A method will be developed to assess the net financial impact of new residential and commercial development and a plan will be implemented to ensure that all new residential and commercial growth pays for itself to the fullest extent possible..."; and

WHEREAS, the South Carolina Development Impact Fee Act (Title 6, Article 9, South Carolina Code of Laws) was enacted by the General Assembly to allow local governments to establish development impact fees under certain conditions; and

WHEREAS, Richland County has adopted a Capital Improvement Program in compliance with the requirements of Section 6-1-960, SC Code of Laws as a prerequisite to adopting development impact fees; and

WHEREAS, Richland County agrees to prepare a report estimating the effect of implementing a development impact fee system on the availability of affordable housing as a prerequisite to adoption of development impact fees [Section 6-1-930 (A) (2)]; and

WHEREAS, said affordable housing study will require outside expert consultant services and an estimated 6 to 8 months to complete; and

WHEREAS, preparation of a road impact fees ordinance and the requisite administrative procedures will require outside expert impact fee consultant services and an estimated 18 to 24 months for completion of these services prior to a Planning Commission recommendation and final County Council adoption.

NOW, THEREFORE, BE IT RESOLVED that the Richland County Council does hereby support the concept of establishing a legally justifiable road impact fee program which applies to all land uses in compliance with the requirements of Section 6-1-900 et seq., South Carolina Code of Laws to be accomplished in two phases as follows:

- Phase 1 Complete the affordable housing study in compliance with the requirements of Section 6-1-930 (A) (2), SC Code of Laws no later than January 1, 2011.
- Phase 2 Within 24 months of County Council authorization of the funds to prepare a road impact fee ordinance and administrative procedures documents in compliance with the requirements of Section 6-1-900 et seq., SC Code of Laws, the Planning Commission shall recommend a road impact fee ordinance for consideration by the County Council.

ADOPTED this 16<sup>th</sup> day of February, 2010.

Paul Livingston, Chair

Richland County Council

Muhielles & XI

ATTEST this Manager MANCH

Clerk of Council